ASTM E-1527-05 Commercial Real Estate Phase One

February 23, 2011

Murphy Creek Self Storage E. Mississippi Ave. / S. Gun Club Road Aurora, CO 80018

Prepared For:

Murphy Creek, LLC A Colorado limited liability company 7964 Kelty Trail Franktown, CO 80116

12034 Bear Park Road, Conifer, Colorado 80433 303-639-8927/Fax 303-838-5825



With Offices in Colorado, Texas, California and Tennessee

PROVIDER DISCLAIMER

The information contained in this report has been obtained from publicly available sources and other secondary sources of information produced by entities other than Environmental Property Investigations, Inc. (EPI, Inc.). Although care has been taken by EPI, Inc. in compiling and checking the information contained in this report to insure that it is current and accurate, EPI, Inc. disclaims any and all liability for any errors, omissions, or inaccuracies in such information and data whether attributable to inadvertence or otherwise, and for any consequences arising there from. The data provided hereunder neither purports to be nor constitutes legal or medical advice. It is further understood that THE PROVIDER MAKES NO REPRESENTATIONS OR WARRANTIES OF ANY KIND, INCLUDING, BUT NOT LIMITED TO, THE WARRANTES OF FITNESS FOR A PARTICULAR PURPOSE OR MERCHANTABILITY, NOR ANY SUCH REPRESENTIONS OR WARRANTIES TO BE IMPLIED WITH RESPECT TO THE DATA FURNISHED, AND THE PROVIDER ASSUMES NO RESPONSIBILITY WITH RESPECT TO CUSTOMERS', ITS EMPLOYEES', CLIENTS', OR CUSTOMERS' USE THEREOF. THE PROVIDER SHALL NOT BE LIABLE FOR ANY SPECIAL, CONSEQUENTIAL, OR EXEMPLARY DAMAGES RESULTING, IN WHOLE OR IN PART, FROM CUSTOMER'S USE OF THE DATA. Liability on the part of EPI, Inc. is limited to the monetary value paid for this report. The report is valid only for the geographical parameters specified on the cover page of this report, and any alteration or deviation from this description will require a new report. This report does not constitute a legal opinion.

ASTM E1527-05 QUALITY CONTROL CHECKLIST



Summary and Conclusions



ASTM Form 1527-05



Site Photographs



Regulatory Database



Maps (when available)



Summary of Non-scope Issues



Statement of Qualifications

Initials: KW Date: February 24, 2011



With Offices in Colorado, Texas, California and Tennessee

Summary of Findings - Recommendations - Conclusions

February 23, 2011

> Client Information

Environmental Property Investigations, Inc. has been retained to conduct an Environmental Site Assessment (ESA 15270-00) Phase One at the vacant lot situated on the SEC of the intersection of E. Mississippi Ave. and S. Gun Club Road, Aurora, CO. This report is provided to Mr. Alan Westfall, Murphy Creek, LLC, 7964 Kelty Trail, Franktown, CO 80116.

The property was inspected during daylight hours. The weather was clear and sunny with dry surface conditions. There was no impediment to the visual inspection of the subject property.

> Purpose of Site Assessment

This assessment is in compliance with the ASTM standard E-1527-05 and is used to determine the recognized environmental conditions that would indicate past or current violations of State or Federal regulations that pertain to CERCLA liability.

Scope of Services

This assessment is in compliance with the ASTM standard E-1527-05 and is used to determine the recognized environmental conditions that would indicate past or current violations of State or Federal regulations that pertain to CERCLA liability. To complete the assessment, EPI conducted the following tasks:

- 1. Reviewed historical Site use to 1940, or the earliest developed date to 1900 (when historical resources were readily available);
- 2. Interviewed Site representatives and occupants regarding current Site operations and past Site uses;
- 3. Reviewed an ASTM one-mile radius search of State and Federal databases;
- 4. Reviewed records currently on file with Federal, State and Local regulatory Agencies:
- 5. Conducted an on-Site inspection of the Property;
- 6. Obtained current photographs of the Site, including Recognized Environmental Conditions at the subject Site (if any);
- 7. Conducted an off-site inspection of adjacent and near-by properties with the potential to impact the Site;
- 8. Inspected the Site for non-scope Recognized Environmental Conditions (if any); and,
- 9. Limited environmental lien research

With Offices in Colorado, Texas, California and Tennessee



Environmental Property Investigations, Inc.

With Offices in Colorado, Texas, California and Tennessee

> Physical Location and Property Description/Site Inspection and Observations

The property is currently an un-occupied vacant lot that has been graded and filled. The lot has been extensively back-filled with what appears to be native soils from local project development. The site previously drained steeply toward the west side where a wetland drain resides. No spills, stains, dumping, or other impacts are noted at the site currently. There are currently no additional observed or recognized environmental conditions at the site at this time.

> Environmental Setting

The property is located in a rural commercial development area of eastern Arapahoe County, CO. No known environmental impacts are observed in the subject parcel area. No known or reported impacts in areas at the site or immediately upgradient to the site are known or reported.

Topography

The property is located on the Murphy Creek, Colorado 7.5 minute Quadrangle Map (USGS, 1965 photo revised in 1994). Based on review of the map, it appears that the area of the site slopes gently to the west, towards the down gradient wetland drainage.

Geology

Review of the Geologic Map of the Colorado Basin, published by the USGS and dated 1974, indicated that the property is located along the Rocky Mountain Front Range physiographic province of North America. In the area of the subject site, near-surface geology is reported to consist of sandy alluvial deposits underlain by inter-bedded clays, shales, and coarse sands overlying granite bedrock.

Hydrology

Review of the Water Resources Data Report for the Denver Groundwater Basin, published by the Colorado Department of Water Resources and dated 1997, indicates that first groundwater beneath the subject site is located in an unnamed, perched aquifer formation with depths of approximately 20 to 30 feet below ground surface (bgs). Beneath the unconfined aquifer lie the Denver Basin Aquifer (from approximately 100 to 1,000 feet thick), the Arapahoe Aquifer (from approximately 300 to 400 feet thick), and the Laramie/Fox Hills Aquifer (from approximately 250 to 350 feet thick).

Shallow groundwater flow is expected to follow the ground level slope of surface elevations towards the nearest dominant open body of water or intermittent stream. The direction of this flow at the site is anticipated to be towards the west.

With Offices in Colorado, Texas, California and Tennessee

Historical Occupancy and Past Uses

Historical occupancy was determined through review of historical city directories, historical aerial photographs, and on-site interviews. Based on review of these sources, it appears that the site has not been previously developed. No records of previous uses of the property were found that would present an adverse impact to the site.

• Aerial Photography and Sanborn Maps

Aerial photography exists for the area of the property for the years 1950 (USDA / NRCS), 1974, 2003, and 2010. Based on review of the available aerial photographs, it appears that the site has been vacant prior to the proposed development. No Sanborn Map Coverage was available for the subject property.

• Database Review

The subject site is not identified on the regulatory database. No UST facilities or other possible environmental impacts are noted in the immediate area. No listed sites are known or otherwise observed in the area.

Adjacent Property Identification

The property is bound to the north by a residential area (up-gradient). The area to the west is bound by a vacant area (down-gradient). The adjacent property to the east is vacant and sparsely developed with residential housing (upgradient). The property to the south consists of an undeveloped vacant lot (cross and down-gradient). None of the adjacent properties appeared to pose an environmental risk to the subject site.

Summary of Non-Scope Issues

No non-scope issues were apparent during the site inspection.

> Conclusions

No Recognized Environmental Conditions were noted at the site at this time.

Recommendations

It is EPI's opinion that no additional investigation of the property is required. This is our professional opinion and summary of findings and recommendations.

With Offices in Colorado, Texas, California and Tennessee

Signature and Declarations

Environmental Property Investigations, Inc. senior personnel have completed the due diligence report according to the requirements of the ASTM E-1527-05 guidance document. EPI, Inc., EPI personnel, employees, or otherwise have no financial interest in the property of the transaction. This report, and its compiled contents, completes the environmental site assessment with no amendments or alterations from what is stated and reported herein.

I declare that, to the best of my professional knowledge and belief, I meet the definition of an Environmental Professional as defined in §3 12.10 of 40 CFR Part 312. I have the specific qualifications based on education, training, and experience to assess a property of the nature, history, and setting of the subject property. I have developed and performed the all appropriate inquiries in conformance with the standards and practices set forth in 40 CFR Part 312.

Round & West

Ronald G. West President / Sr. Environmental Scientist

With Offices in Colorado, Texas, California and Tennessee

Appendix 1 Field Inspection Summary Forms

With Offices in Colorado, Texas, California and Tennessee

1.0 SITE ADDRESS/LEGAL DESCRIPTION

Street Address	SEC of E. Mississippi Ave. and S. Gun Club Road
City, State, ZIP Code	Aurora, CO 80018
County	Douglas
Lot, Block, Subdivision	NA
Parcel Number	NA

2.0 EXISTING SITE IMPROVEMENTS

(Buildings, Paving, Parking Areas, Fencing, Drainage Systems, Water Bodies, Power Lines, Total Acreage, etc.)

Vacant excavated lot prepped for development

3.0 EXISTING SITE TOPOGRAPHY

Direction of topographic gradient:	W
Direction of ground surface flow (storm water):	W
On-site/Adjacent streams, creeks, lakes, etc.:	W
Other	

4.0 SITE OPERATIONS

4.1 GENERAL DESCRIPTION OF SITE OPERATIONS

Vacant excavated lot prepped for development

4.2 SPECIFIC SITE OPERATIONS OF CONCERN

		DESCRIPTION
Landfill	No	
Waste Treatment Facility	No	
Waste Incineration	No	
Recycling Facility	No	
Junk Yard/Scrap Yard	No	
Gasoline Station	No	
Motor Vehicle Repair Facility	No	
Machine Shop	No	
Airport	No	
Railroad Yard/Railroad Spur	No	

Environmental Property Investigations, Inc. *With Offices in Colorado, Texas, California and Tennessee*

Freight Terminal	No	
Power Plant	No	
Asphalt/Cement Plant	No	
Oil & Gas Production or Refining	No	
Mining Facility	No	
Foundry/Casting operation	No	
Pesticide Manufacturing or Storage	No	
Chemical Manufacturing or Treatment	No	
Metal Plating or Finishing	No	
Metal Fabrication or Production	No	
Textile Manufacturing	No	
Wood Preservation or Finishing	No	
Paper Manufacturing	No	
Printing Industries	No	
Pharmaceutical Production	No	
Plastic Fabrication or Manufacturing	No	
Livestock Feed or Finishing Lot	No	
Agricultural Production	No	
Explosives Manufacturing	No	
Dry Cleaning Facilities	No	
Ink, Dye or Paint Manufacturing	No	
Photochemical Laboratories	No	
Analytical Laboratories	No	
Fertilizer Manufacturing	No	
(Compost Activities) Hazardous Waste TSD Facility	No	

With Offices in Colorado, Texas, California and Tennessee

5.0 DESCRIPTION OF EXISTING SITE UTILITIES

		DESCRIPTION
Municipal Water System	No	available
Municipal Sewer System	No	available
On-site Potable Water Well(s)	No	
on-site i otable water wen(s)	110	
On-site Septic System (s)	No	
On-Site Power Source(s)	No	
(Natural gas/ electrical source)		
On-Site Generator(s)	No	
(Power source, size, location, use)		
Other		

6.0 STORAGE TANK (S)

		DESCRIPTION
Underground Storage Tank(s)	No	
(Size, age, contents, location, regulatory status)		
Aboveground Storage Tank(s)	No	
(Size, age, contents, location, regulatory status)		
Fuel Island(s)	No	
(Source, age, contents, location)		
Fuel Pump(s)	No	
(Source, age, contents, location)		
Pipeline(s)	No	
(Source, age, contents, location)		
Evidence of Former Storage Tanks	No	
(Vent pipes, concrete pads, saddles)		
Evidence of Former Pump Islands	No	
(Concrete cut-outs, saddles, size, location)		
Oil/Water Separators	No	
(Size, age, contents, location)		
Other		

With Offices in Colorado, Texas, California and Tennessee

7.0 HAZARDOUS MATERIAL/HAZARDOUS WASTE USE, STORAGE AND DISPOSAL

		DESCRIPTION
Hazardous Material Storage	No	
(Type and number of storage containers,		
contents, use at site, location, known regulatory		
status)		
Hazardous Waste Storage	No	
(Type and number of storage containers,		
contents, how generated, location, known		
regulatory status, manifests)		
Other		

8.0 SURFACE IMPOUNDMENTS (PITS/PONDS/LAGOONS)

		DESCRIPTION
Lined Discharge Impoundment(s)	No	
(Size, discharge source, age, contents, location)		
Unlined Discharge Impoundment(s)	No	
(Size, discharge source, age, contents, location)		
Other		

9.0 GROUND SURFACE CONDITIONS

		DESCRIPTION
Stained Soil	No	
(Size, depth, color, odor, potential source)		
Stained Pavement (Concrete/Asphalt)	No	
(Size, depth, color, odor, potential source)		
Oily Sheen on Surface Water	No	
(Color, odor, potential source)		
Distressed or Discolored Vegetation	No	
(Extent, condition, location, potential source)		
Illegal Dumping	No	
(Type, size, location)		
Burial Activities	No	
(Surface expression, location, potential source)		
Other		

With Offices in Colorado, Texas, California and Tennessee

10.0 ON-SITE REMEDIAL OPERATIONS

		DESCRIPTION
Remedial Operations	No	
(Purpose, specifications, location, age.)		
Groundwater Wells	No	
(Number, location, any known specifications)		
Other		Manure composting

11.0 MISCELLANEOUS

		DESCRIPTION
Leaking Transformers	No	
(Potential PCB-contents, age, ownership)		
Hydraulic Lifts	No	
(Age, location, condition)		
Other	No	

12.0 ADJACENT PROPERTY INSPECTION

12.1 NORTH- Vacant

12.1.1 LOCATION

With respect to the current topographic gradient, this site is located:	
Cross and down-gradient	
With respect to the former topographic gradient (if any), this site is located:	
(i.e., based on historical topographic maps)	
Cross and down-gradient	
With respect to the inferred groundwater gradient, this site is located:	
Down and cross-gradient	

12.1.2 SPECIFIC AREAS OF CONCERN

		DESCRIPTION
Landfill	No	
Waste Treatment Facility	No	
Waste Incineration	No	
Recycling Facility	No	
Junk Yard/Scrap Yard	No	
Gasoline Station	No	
Motor Vehicle Repair Facility	No	

Environmental Property Investigations, Inc. *With Offices in Colorado, Texas, California and Tennessee*

Machine Shop	No	
Airport	No	
Railroad Yard/Railroad Spur	No	
Freight Terminal	No	
Power Plant	No	
Asphalt/Cement Plant	No	
Oil & Gas Production or Refining	No	
Mining Facility	No	
Foundry/Casting operation	No	
Pesticide Manufacturing or Storage	No	
Chemical Manufacturing or Treatment	No	
Metal Plating or Finishing	No	
Metal Fabrication or Production	No	
Textile Manufacturing	No	
Wood Preservation or Finishing	No	
Paper Manufacturing	No	
Printing Industries	No	
Pharmaceutical Production	No	
Plastic Fabrication or Manufacturing	No	
Livestock Feed or Finishing Lot	No	
Agricultural Production	No	
Explosives Manufacturing	No	
Dry Cleaning Facilities	No	
Ink, Dye or Paint Manufacturing	No	
Photochemical Laboratories	No	
Analytical Laboratories	No	
Fertilizer Manufacturing	No	
(Compost Activities) Hazardous Waste TSD Facility	No	

With Offices in Colorado, Texas, California and Tennessee

12.2 SOUTH - Vacant native land tract

12.2.1 LOCATION

With respect to the current topographic gradient, this site is located:

Up and cross-gradient

With respect to the former topographic gradient (if any), this site is located: (*i.e.*, based on historical topographic maps)

Up and cross-gradient

With respect to the inferred groundwater gradient, this site is located:

Up and cross-gradient

12.2.2 SPECIFIC AREAS OF CONCERN

		DESCRIPTION
Landfill	No	
Waste Treatment Facility	No	
Waste Incineration	No	
Recycling Facility	No	
Junk Yard/Scrap Yard	No	
Gasoline Station	No	
Motor Vehicle Repair Facility	No	
Machine Shop	No	
Airport	No	
Railroad Yard/Railroad Spur	No	
Freight Terminal	No	
Power Plant	No	
Asphalt/Cement Plant	No	
Oil & Gas Production or Refining	No	
Mining Facility	No	
Foundry/Casting operation	No	
Pesticide Manufacturing or Storage	No	
Chemical Manufacturing or Treatment	No	
Metal Plating or Finishing	No	

With Offices in Colorado, Texas, California and Tennessee

Metal Fabrication or Production	No	
Textile Manufacturing	No	
Wood Preservation or Finishing	No	
Paper Manufacturing	No	
Printing Industries	No	
Pharmaceutical Production	No	
Plastic Fabrication or Manufacturing	No	
Livestock Feed or Finishing Lot	No	
Agricultural Production	No	
Explosives Manufacturing	No	
Dry Cleaning Facilities	No	
Ink, Dye or Paint Manufacturing	No	
Photochemical Laboratories	No	
Analytical Laboratories	No	
Fertilizer Manufacturing (Compost Activities)	No	

12.3 EAST - Vacant and extends to residential

12.3.1 LOCATION

With respect to the current topographic gradient, this site is located:

Up and Cross-gradient

With respect to the former topographic gradient (if any), this site is located: (*i.e.*, *based on historical topographic maps*)

Up and Cross-gradient

With respect to the inferred groundwater gradient, this site is located:

Up and Cross-gradient

12.3.2 SPECIFIC AREAS OF CONCERN

		DESCRIPTION
Landfill	No	
Waste Treatment Facility	No	
Waste Incineration	No	

Environmental Property Investigations, Inc. *With Offices in Colorado, Texas, California and Tennessee*

Recycling Facility	No	
Junk Yard/Scrap Yard	No	
Gasoline Station	No	
Motor Vehicle Repair Facility	No	
Machine Shop	No	
Airport	No	
Railroad Yard/Railroad Spur	No	
Freight Terminal	No	
Power Plant	No	
Asphalt/Cement Plant	No	
Oil & Gas Production or Refining	No	
Mining Facility	No	
Foundry/Casting operation	No	
Pesticide Manufacturing or Storage	No	
Chemical Manufacturing or Treatment	No	
Metal Plating or Finishing	No	
Metal Fabrication or Production	No	
Textile Manufacturing	No	
Wood Preservation or Finishing	No	
Paper Manufacturing	No	
Printing Industries	No	
Pharmaceutical Production	No	
Plastic Fabrication or Manufacturing	No	
Livestock Feed or Finishing Lot	No	
Agricultural Production	No	
Explosives Manufacturing	No	
Dry Cleaning Facilities	No	
		12/32

With Offices in Colorado, Texas, California and Tennessee

Ink, Dye or Paint Manufacturing	No	
Photochemical Laboratories	No	
Analytical Laboratories	No	
Fertilizer Manufacturing (Compost Activities)	No	
Hazardous Waste TSD Facility	No	
Other		

12.4 WEST - Vacant

12.4.1 LOCATION

With respect to the current topographic gradient, this site is located:

Down-gradient

With respect to the former topographic gradient (if any), this site is located: *(i.e., based on historical topographic maps)*

Down-gradient

With respect to the inferred groundwater gradient, this site is located:

Down-gradient

12.4.2 SPECIFIC AREAS OF CONCERN

		DESCRIPTION
Landfill	No	
Waste Treatment Facility	No	
Waste Incineration	No	
Recycling Facility	No	
Junk Yard/Scrap Yard	No	
Gasoline Station	No	
Motor Vehicle Repair Facility	No	
Machine Shop	No	
Airport	No	
Railroad Yard/Railroad Spur	No	
Freight Terminal	No	
Power Plant	No	
Power Plant	No	

Environmental Property Investigations, Inc. *With Offices in Colorado, Texas, California and Tennessee*

No	
No	
	No No No <

With Offices in Colorado, Texas, California and Tennessee

12.5 NEIGHBORHOOD INSPECTION (WITHIN 1/8-MILE OF SITE)

12.5.1 LOCATION

The general neighborhood is described as:
Undeveloped and light residential
Nearby sites of concern include:
None
With respect to the current topographic gradient, this site/these sites is/are located:
None
With respect to the former topographic gradient (if any), this site/these sites is/are located:
(i.e., based on historical topographic maps)
None
With respect to the inferred groundwater gradient, this site/these sites is/are located:
None

12.5.2 SPECIFIC NEIGHBORHOOD AREAS OF CONCERN

		DESCRIPTION
Landfill	No	
Waste Treatment Facility	No	
Waste Incineration	No	
Recycling Facility	No	
Junk Yard/Scrap Yard	No	
Gasoline Station	No	
Motor Vehicle Repair Facility	No	
Machine Shop	No	
Airport	No	
Railroad Yard/Railroad Spur	No	
Freight Terminal	No	
Power Plant	No	
Asphalt/Cement Plant	No	
Oil & Gas Production or Refining	No	
Mining Facility	No	
Foundry/Casting operation	No	
Pesticide Manufacturing or Storage	No	
Chemical Manufacturing or Treatment	No	

Environmental Property Investigations, Inc. *With Offices in Colorado, Texas, California and Tennessee*

Metal Plating or Finishing	No	
Metal Fabrication or Production	No	
Textile Manufacturing	No	
Wood Preservation or Finishing	No	
Paper Manufacturing	No	
Printing Industries	No	
Pharmaceutical Production	No	
Plastic Fabrication or Manufacturing	No	
Livestock Feed or Finishing Lot	No	
Agricultural Production	No	
Explosives Manufacturing	No	
Dry Cleaning Facilities	No	
Ink, Dye or Paint Manufacturing	No	
Photochemical Laboratories	No	
Analytical Laboratories	No	
Fertilizer Manufacturing (Compost Activities)	No	
Hazardous Waste TSD Facility	No	

Environmental Property Investigations, Inc. *With Offices in Colorado, Texas, California and Tennessee*

NOTES:	

With Offices in Colorado, Texas, California and Tennessee

NON-SCOPE ISSUES CHECKLIST

1.0 ASBESTOS

SUSPECT MATERIALS		DESCRIPTION (Location, appearance, condition, age)
Suspended Ceiling Tiles	No	(Location, appearance, contaition, age)
Glued-on Ceiling Tiles	No	
Acoustical "Popcorn" Texture Material	No	
Vinyl Floor Tiles/Mastic	No	
Sheet Linoleum/Mastic	No	
Thermal Insulation/Pipe wrap	No	
Sprayed –on Structural Fireproofing	No	
Transite Siding	No	
Other		
Recommendation for Additional Asbestos Investigation?		No
Description of Concern/Reason for Opinion : Vacant lot		

2.0 RADON

Is the site located in an area of increased radon levels?	No
Have increased radon levels been specifically identified at the site?	No
If the site is located in an area of increased radon levels, are the site building(s) occupied for more than 12 hours per day?	No
Recommendation for Additional Radon Investigation?	No
Description of Concern/Reason for Opinion – Vacant lot	

3.0 LEAD-BASED PAINT

Are the painted surfaces at the site (if any) in bad condition, with significant peeling, chipping or cracking?	No
Are the painted surfaces at the site (if any) older than 1979?	No
Are the structures at the site subject to HUD Title X reporting?	No
Are any records relating to the HUD Title X reporting available for review?	No
Recommendation for Additional Lead-Based Paint Investigation?	No
Description of Concern/Reason for Opinion:	

With Offices in Colorado, Texas, California and Tennessee

4.0 LEAD IN DRINKING WATER/WATER QUALITY

Based on age and construction, are soldered joints probable in the site structure(s)?	No
If serviced by a municipal water supply, are there any records indicating increased levels of organic or inorganic contaminants?	No
If serviced by a private water well, are there any records indicating increased levels of organic or inorganic contaminants?	No
If serviced by a private water well, are there any records indicating the well is out of compliance with existing testing and permitting requirements?	No
Recommendation for Additional Lead In Drinking Water/ Water Quality Investigation?	No
Description of Concern/Reason for Opinion: Vacant lot	I

5.0 DESIGNATED WETLANDS/POTENTIAL WETLANDS

Does the site encompass any rivers, streams, creeks, ditches, ponds, lakes or marshy areas that would currently be described as a wetland?	Yes	
Does the site encompass any rivers, streams, creeks, ditches, ponds, lakes or marshy areas that are currently dry but that could have been described as a wetlands in the past?	Yes	
Has the United States Army Corp of Engineers identified any portion of the site as a wetland?		No
Does an adjoining site encompass any rivers, streams, creeks, ditches, ponds, lakes or marshy areas that would currently be described as a wetlands?	Yes	
Does an adjoining site encompass any rivers, streams, creeks, ditches, ponds, lakes or marshy areas that are currently dry but that could have been described as wetlands in the past?	Yes	
Has the US Army Corp of Engineers identified any portion of an adjoining site as a wetlands?	Yes	
Recommendation for Additional Wetlands Investigation?		No
Drainage to south is likely qualified wetland. No encroachment allowed into drainage		1

6.0 ENDANGERED AND THREATENED SPECIES

Has the United States Fish and Wildlife Service identified any endangered species on the subject site?	No
Has the United States Fish and Wildlife Service identified any threatened species on a site located adjacent to the subject property?	No
Recommendation for Additional Endangered or Threatened Species Investigation?	No
Description of Concern/Reason for Opinion: None known	

8.0 REGULATORY COMPLIANCE

Is there evidence to suggest that the site may be in violation of Federal, State or Municipal environmental regulatory obligations?	No
Does the regulatory database indicate that the site is in violation of any Federal, State or Municipal	No

With Offices in Colorado, Texas, California and Tennessee

environmental regulations?	
Recommendation for Additional Regulatory Compliance Investigation?	No
Description of Concern/Reason for Opinion: None	

9.0 INDOOR AIR QUALITY

Is there evidence to suggest that the site may be in violation of any State, Federal or Municipal air emissions permit(s)?	No
Are any unusual fumes, odors or vapors present?	No
If any unusual fumes, odors or vapors are present, is the site used for residential purposes?	No
Recommendation for Additional Indoor Air Quality Investigation?	No
Description of Concern/Reason for Opinion:	
No issues	

10.0 CULTURAL, ECOLOGICAL AND ARCHEOLOGICAL RESOURCES

Has any portion of the site been identified on the National Historic Register?	No
Given the historical use and/or architectural history of the site, is it likely that the site would be considered for listing on the National Historic Register?	No
Could natural features at the site (if any) be considered a unique ecological resource of importance to Federal, State or Municipal agencies? (<i>i.e., unique ecological features that may be important to protect from development</i>)	No
Is the site located within American Indian Tribal Lands?	No
Was any evidence of American Indian burial mounds, pottery shards, or other archeological artifacts noted?	No
Recommendation for Additional Cultural, Ecological or Archeological Resource Investigation?	No
Description of Concern/Reason for Opinion: No issues	I

11.0 HIGH-VOLTAGE POWER LINES/POWER SUBSTATIONS

Are high-voltage power lines located on or near the site?	No
Are electrical substations located on or near the site?	No
Has the site reported any unusual static charges or significantly higher electro-magnetic forces?	No
Recommendation for Additional High-Voltage Power Lines or Electrical Substation Investigation?	No
Description of Concern/Reason for Opinion None present	

With Offices in Colorado, Texas, California and Tennessee

12.0 MOLD

Any visual indications of mold	No	
Any water or other concerns related to possible mold growth	No	
Recommendation for Additional Mold Investigation?	No	
Description of Concern/Reason for Opinion:		

13.0 METHAMPHETAMINE LABORATORIES

Recommendation for Additional Methamphetamine Investigation?		No
Description of Concern/Reason for Opinion:	I	
None noted		

14.0 MISCELLANEOUS

Recommendation for Additional Investigation?	No
Description of Concern/Reason for Opinion:	

With Offices in Colorado, Texas, California and Tennessee


Appendix 2 EDR Database Summary

With Offices in Colorado, Texas, California and Tennessee

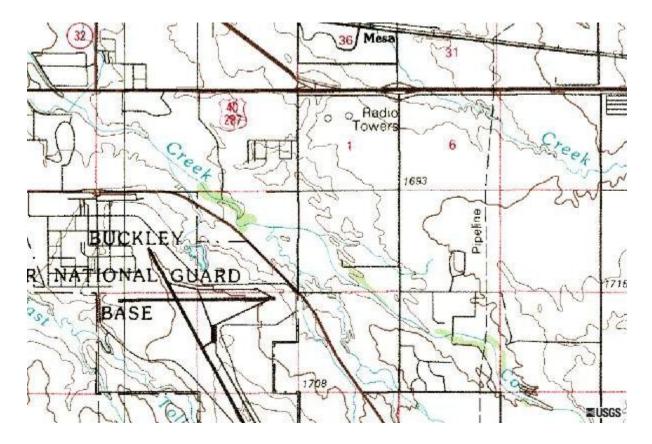
Appendix 3 Photos / Maps / Documents

With Offices in Colorado, Texas, California and Tennessee

Photographic Log



With Offices in Colorado, Texas, California and Tennessee



USGS 1981

With Offices in Colorado, Texas, California and Tennessee

Aerial Photos



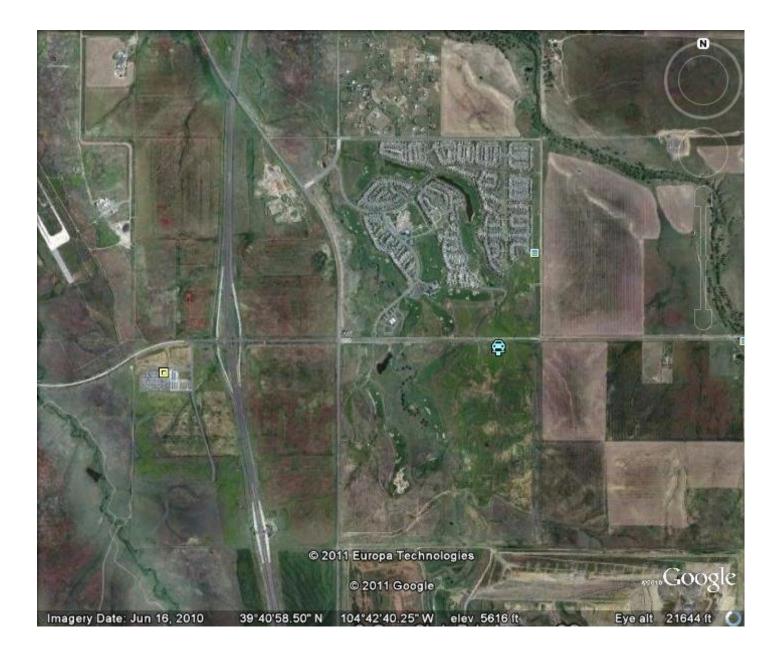
1999

Environmental Property Investigations, Inc. *With Offices in Colorado, Texas, California and Tennessee*



2002

With Offices in Colorado, Texas, California and Tennessee



With Offices in Colorado, Texas, California and Tennessee

Ronald West Professional Biography

Mr. West is a graduate of Mesa State College (Asc. Chemistry) and Colorado State University (BSc. Microbiology and Chemistry, Environmental Toxicology, and Doctoral Candidate Microbiology / Biochemistry). Upon completion he was employed by the University Health Science Center as the principal investigator for a project to recertify the use of chlorine for the disinfection of water and wastewater. The project was for the USEPA-EMSL Cincinnati labs, the Colorado Department of Health, Metro-Denver Waste Water, and the Denver Water Department. Upon completion of this investigation Mr. West was employed as an analytical chemist at Metro-Denver Waste Water District. Mr. West entered the private sector of the environmental market as a Senior applications specialist and Regional Manager for companies involved in the analytical testing of inorganic and organic pollutants in water, waste water and soils. This included plant process streams and effluent monitoring events in conjunction with NPL and CERCLIS sites.

Mr. West has provided consulting services to over 1100 companies in the United States, Canada, and Mexico in the past 20 years. These companies have been involved in the chemical, petrochemical, pharmaceutical, food, mining, biotech, rubber industry, Real Estate, Banking, and Investment companies. These projects included the writing of standard operating procedures for worldwide operations, method development, and guidance with respect to SDWA, RCRA, CERCLA, NIOSH, and CLP methods. Mr. West is involved in the daily operations of the company in reviewing all technical papers, remediation projects, and daily activities of the professional staff. Mr. West has performed over 3500 Phase One site investigations on properties located across the country. Mr. West has also performed over 1000 Phase II surface and sub-surface investigations nationally. Mr. West has been involved in the remediation and closure of over 100 sites across the country.

Mr. West is OSHA 40 Hour certified, is a licensed asbestos inspector in the State of Colorado, is a certified AHERA inspector, and is the EPI Corporate Health and Safety Officer. Mr. West is a member of the American Chemical Society, American Society of Microbiology, American Society of Testing and Materials, American Foundrymen's Society, Clandestine Laboratory Investigators Association, and the National Academy of Environmental Toxicologists and Chemists, and the American Society of Environmental Consultants. Mr. West has also served on numerous ASTM methods committees.

Murphy Creek

E. Mississippi Ave. / Gun Club Road Aurora, CO 80018

Inquiry Number: 2998397.2 February 23, 2011

Certified Sanborn® Map Report



440 Wheelers Farms Road Milford, CT 06461 800.352.0050 www.edrnet.com

Certified Sanborn® Map Report

Site Name:	Client Name:	
Murphy Creek	EPI - Envtl. Prop. Invest. Inc	
E. Mississippi Ave. / Gun Club	12034 Bear Park Road	EDR [®] Environmental Data Resources Inc
Aurora, CO 80018	Conifer, CO 80433	
EDR Inquiry # 2998397.2	Contact: Ron West	

The complete Sanborn Library collection has been searched by EDR, and fire insurance maps covering the target property location provided by EPI - Envtl. Prop. Invest. Inc were identified for the years listed below. The certified Sanborn Library search results in this report can be authenticated by visiting www.edrnet.com/sanborn and entering the certification number. Only Environmental Data Resources Inc. (EDR) is authorized to grant rights for commercial reproduction of maps by Sanborn Library LLC, the copyright holder for the collection.

Certified Sanborn Results:

Site Name: Address: City, State, Zip:	Murphy Creek E. Mississippi Ave. / Gun Club Road Aurora, CO 80018
Cross Street:	
P.O. #	NA
Project:	Westfall
Certification #	13BB-4397-B73C

UNMAPPED PROPERTY

This report certifies that the complete holdings of the Sanborn Library, LLC collection have been searched based on client supplied target property information, and fire insurance maps covering the target property were not found.



2/23/11

Sanborn® Library search results Certification # 13BB-4397-B73C

The Sanborn Library includes more than 1.2 million Sanborn fire insurance maps, which track historical property usage in approximately 12,000 American cities and towns. Collections searched:

Library of Congress
University Publications of America
EDR Private Collection

The Sanborn Library LLC Since 1866™

Limited Permission To Make Copies

EPI - Envtl. Prop. Invest. Inc (the client) is permitted to make up to THREE photocopies of this Sanborn Map transmittal and each fire insurance map accompanying this report solely for the limited use of its customer. No one other than the client is authorized to make copies. Upon request made directly to an EDR Account Executive, the client may be permitted to make a limited number of additional photocopies. This permission is conditioned upon compliance by the client, its customer and their agents with EDR's copyright policy; a copy of which is available upon request.

Disclaimer - Copyright and Trademark notice

This Report contains certain information obtained from a variety of public and other sources reasonably available to Environmental Data Resources, Inc. It cannot be concluded from this Report that coverage information for the target and surrounding properties does not exist from other sources. NO WARRANTY EXPRESSED OR IMPLIED, IS MADE WHATSOEVER IN CONNECTION WITH THIS REPORT. ENVIRONMENTAL DATA RESOURCES, INC. SPECIFICALLY DISCLAIMS THE MAKING OF ANY SUCH WARRANTIES, INCLUDING WITHOUT LIMITATION, MERCHANTABILITY OR FITNESS FOR A PARTICULAR USE OR PURPOSE. ALL RISK IS ASSUMED BY THE USER. IN NO EVENT SHALL ENVIRONMENTAL DATA RESOURCES, INC. BE LIABLE TO ANYONE, WHETHER ARISING OUT OF ERRORS OR OMISSIONS, NEGLIGENCE, ACCIDENT OR ANY OTHER CAUSE, FOR ANY LOSS OF DAMAGE, INCLUDING, WITHOUT LIMITATION, SPECIAL, INCIDENTAL CONSEQUENTIAL, OR EXEMPLARY DAMAGES. ANY LIABILITY ON THE PART OF ENVIRONMENTAL DATA RESOURCES, INC. IS STRICTLY LIMITED TO A REFUND OF THE AMOUNT PAID FOR THIS REPORT. Purchaser accepts this Report "AS IS". Any analyses, estimates, ratings, environmental risk for any property. Only a Phase I Environmental Site Assessment performed by an environmental professional can provide information regarding the environmental risk for any property. Additionally, the information provided in this Report is not to be construed as legal advice.

Copyright 2011 by Environmental Data Resources, Inc. All rights reserved. Reproduction in any media or format, in whole or in part, of any report or map of Environmental Data Resources, Inc., or its affiliates, is prohibited without prior written permission.

EDR and its logos (including Sanborn and Sanborn Map) are trademarks of Environmental Data Resources, Inc. or its affiliates. All other trademarks used herein are the property of their respective owners.

Murphy Creek

E. Mississippi Ave. / Gun Club Road Aurora, CO 80018

Inquiry Number: 2998397.1s February 23, 2011

The EDR Radius Map[™] Report



440 Wheelers Farms Road Milford, CT 06461 Toll Free: 800.352.0050 www.edrnet.com

TABLE OF CONTENTS

SECTION

PAGE

ES1
2
3
1
7
3
GR-1
23

GEOCHECK ADDENDUM

GeoCheck - Not Requested

Thank you for your business. Please contact EDR at 1-800-352-0050 with any questions or comments.

Disclaimer - Copyright and Trademark Notice

This Report contains certain information obtained from a variety of public and other sources reasonably available to Environmental Data Resources, Inc. It cannot be concluded from this Report that coverage information for the target and surrounding properties does not exist from other sources. NO WARRANTY EXPRESSED OR IMPLIED, IS MADE WHATSOEVER IN CONNECTION WITH THIS REPORT. ENVIRONMENTAL DATA RESOURCES, INC. SPECIFICALLY DISCLAIMS THE MAKING OF ANY SUCH WARRANTIES, INCLUDING WITHOUT LIMITATION, MERCHANTABILITY OR FITNESS FOR A PARTICULAR USE OR PURPOSE. ALL RISK IS ASSUMED BY THE USER. IN NO EVENT SHALL ENVIRONMENTAL DATA RESOURCES, INC. BE LIABLE TO ANYONE, WHETHER ARISING OUT OF ERRORS OR OMISSIONS, NEGLIGENCE, ACCIDENT OR ANY OTHER CAUSE, FOR ANY LOSS OF DAMAGE, INCLUDING, WITHOUT LIMITATION, SPECIAL, INCIDENTAL, CONSEQUENTIAL, OR EXEMPLARY DAMAGES. ANY LIABILITY ON THE PART OF ENVIRONMENTAL DATA RESOURCES, INC. IS STRICTLY LIMITED TO A REFUND OF THE AMOUNT PAID FOR THIS REPORT. Purchaser accepts this Report "AS IS". Any analyses, estimates, ratings, environmental risk levels or risk codes provided in this Report are provided for illustrative purposes only, and are not intended to provide, nor should they be interpreted as providing any facts regarding, or prediction or forecast of, any environmental risk for any property. Only a Phase I Environmental St Assessment performed by an environmental professional can provide information regarding the environmental risk for any property. Additionally, the information provided in this Report is not to be construed as legal advice.

Copyright 2011 by Environmental Data Resources, Inc. All rights reserved. Reproduction in any media or format, in whole or in part, of any report or map of Environmental Data Resources, Inc., or its affiliates, is prohibited without prior written permission.

EDR and its logos (including Sanborn and Sanborn Map) are trademarks of Environmental Data Resources, Inc. or its affiliates. All other trademarks used herein are the property of their respective owners.

A search of available environmental records was conducted by Environmental Data Resources, Inc (EDR). The report was designed to assist parties seeking to meet the search requirements of EPA's Standards and Practices for All Appropriate Inquiries (40 CFR Part 312), the ASTM Standard Practice for Environmental Site Assessments (E 1527-05) or custom requirements developed for the evaluation of environmental risk associated with a parcel of real estate.

TARGET PROPERTY INFORMATION

ADDRESS

E. MISSISSIPPI AVE. / GUN CLUB ROAD AURORA, CO 80018

COORDINATES

Latitude (North):	39.694000 - 39° 41' 38.4''
Longitude (West):	104.719400 - 104° 43' 9.8''
Universal Tranverse Mercator:	Zone 13
UTM X (Meters):	524059.2
UTM Y (Meters):	4393623.5
Elevation:	5596 ft. above sea level

USGS TOPOGRAPHIC MAP ASSOCIATED WITH TARGET PROPERTY

Target Property Map:	39104-F6 COAL CREEK, CO
Most Recent Revision:	1994

TARGET PROPERTY SEARCH RESULTS

The target property was not listed in any of the databases searched by EDR.

DATABASES WITH NO MAPPED SITES

No mapped sites were found in EDR's search of available ("reasonably ascertainable ") government records either on the target property or within the search radius around the target property for the following databases:

STANDARD ENVIRONMENTAL RECORDS

Federal NPL site list

NPL	National Priority List
Proposed NPL	Proposed National Priority List Sites
NPL LIENS	Federal Superfund Liens

Federal Delisted NPL site list

Delisted NPL..... National Priority List Deletions

Federal CERCLIS list

Federal CERCLIS NFRAP site List

CERC-NFRAP...... CERCLIS No Further Remedial Action Planned

Federal RCRA CORRACTS facilities list

CORRACTS..... Corrective Action Report

Federal RCRA non-CORRACTS TSD facilities list

RCRA-TSDF..... RCRA - Treatment, Storage and Disposal

Federal RCRA generators list

RCRA-LQG	RCRA - Large Quantity Generators
RCRA-SQG	RCRA - Small Quantity Generators
RCRA-CESQG	RCRA - Conditionally Exempt Small Quantity Generator

Federal institutional controls / engineering controls registries

US ENG CONTROLS	Engineering Controls Sites List
US INST CONTROL	Sites with Institutional Controls

Federal ERNS list

ERNS_____ Emergency Response Notification System

State- and tribal - equivalent CERCLIS

SHWS______ This state does not maintain a SHWS list. See the Federal CERCLIS list and Federal NPL list.

State and tribal landfill and/or solid waste disposal site lists

SWF/LF..... Solid Waste Sites & Facilities

State and tribal leaking storage tank lists

LUST	Leaking Underground Storage Tank List
LUST TRUST	
LAST	Leaking Aboveground Storage Tank Listing
	Leaking Underground Storage Tanks on Indian Land

State and tribal registered storage tank lists

UST	Underground Storage Tank Database
AST	Aboveground Tank List
INDIAN UST	Underground Storage Tanks on Indian Land
FEMA UST	Underground Storage Tank Listing

State and tribal institutional control / engineering control registries

AUL..... Environmental Real Covenants List

State and tribal voluntary cleanup sites

ADDITIONAL ENVIRONMENTAL RECORDS

Local Brownfield lists

US BROWNFIELDS..... A Listing of Brownfields Sites

Local Lists of Landfill / Solid Waste Disposal Sites

DEBRIS REGION 9	. Torres Martinez Reservation Illegal Dump Site Locations
ODI	Open Dump Inventory
HIST LF	Historical Landfill List
SWRCY	Registered Recyclers Listing
INDIAN ODI	Report on the Status of Open Dumps on Indian Lands

Local Lists of Hazardous waste / Contaminated Sites

US CDL	Clandestine Drug Labs
CDL	Meth Lab Locations
US HIST CDL	National Clandestine Laboratory Register

Local Land Records

LIENS 2	CERCLA Lien Information
LUCIS	Land Use Control Information System

Records of Emergency Release Reports

HMIRS	Hazardous Materials Information Reporting System
CO ERNS	Spills Database

Other Ascertainable Records

RCRA-NonGen	
DOT OPS	Incident and Accident Data
FUDS	Formerly Used Defense Sites
CONSENT	Superfund (CERCLA) Consent Decrees
ROD	Records Of Decision
UMTRA	Uranium Mill Tailings Sites
MINES	_ Mines Master Index File
TRIS	_ Toxic Chemical Release Inventory System
TSCA	Toxic Substances Control Act
FTTS	- FIFRA/ TSCA Tracking System - FIFRA (Federal Insecticide, Fungicide, & Rodenticide
	Act)/TSCA (Toxic Substances Control Act)
HIST FTTS	- FIFRA/TSCA Tracking System Administrative Case Listing

ICIS PADS MLTS RADINFO RAATS METHANE SITE Methane Investigation DRYCLEANERS NPDES AIRS UMTRA ASBESTOS INDIAN RESERV SCRD DRYCLEANERS COAL ASH DOE	Permitted Facility Listing Permitted Facility & Emissions Listing Uranium Mill Tailings Sites Asbestos Abatement & Demolition Projects
	PCB Transformer Registration Database Coal Combustion Residues Surface Impoundments List

EDR PROPRIETARY RECORDS

EDR Proprietary Records

Manufactured Gas Plants	EDR Proprietary Manufactured Gas Plants
EDR Historical Auto Stations_	EDR Proprietary Historic Gas Stations
EDR Historical Cleaners	EDR Proprietary Historic Dry Cleaners

SURROUNDING SITES: SEARCH RESULTS

Surrounding sites were identified in the following databases.

Elevations have been determined from the USGS Digital Elevation Model and should be evaluated on a relative (not an absolute) basis. Relative elevation information between sites of close proximity should be field verified. Sites with an elevation equal to or higher than the target property have been differentiated below from sites with an elevation lower than the target property. Page numbers and map identification numbers refer to the EDR Radius Map report where detailed data on individual sites can be reviewed.

Sites listed in **bold italics** are in multiple databases.

Unmappable (orphan) sites are not considered in the foregoing analysis.

ADDITIONAL ENVIRONMENTAL RECORDS

Other Ascertainable Records

DOD: Consists of federally owned or administered lands, administered by the Department of Defense, that have any area equal to or greater than 640 acres of the United States, Puerto Rico, and the U.S. Virgin Islands.

A review of the DOD list, as provided by EDR, and dated 12/31/2005 has revealed that there is 1 DOD

Address

site within approximately 1 mile of the target property.

Equal/Higher Elevation

Dire

rection / Distance			Map ID	Page

BUCKLEY AIR NATIONAL GUARD AF

W 1/2 - 1 (0.849 mi.) 0 7

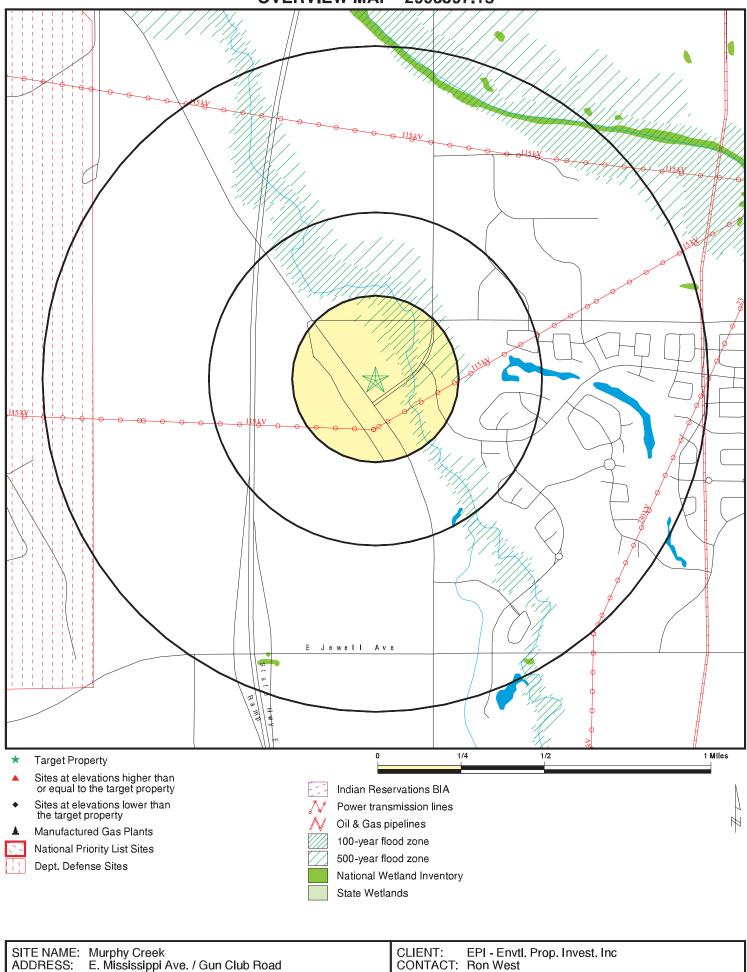
Due to poor or inadequate address information, the following sites were not mapped. Count: 8 records.

Site Name

SAND CREEK APRATMENTS LOWRY TRAINING ANNEX NAVY DRI SITE FORMER LOWRY AFB TITAN MISSILE SIT CHERRY CREEK DAM PARKER RD CHERRY CREEK DAM & PARKER RD CHERRY CREEK DAM & PARKER RD CHERRY CREEK RESERVOIR WESTERLY CREEK SANITARY SEWER Database(s)

FTTS, HIST FTTS CERCLIS, FINDS CERCLIS, FINDS ERNS ERNS ERNS ERNS FINDS

OVERVIEW MAP - 2998397.1s



ADDRESS:

LAT/LONG:

E. Mississippi Ave. / Gun Club Road

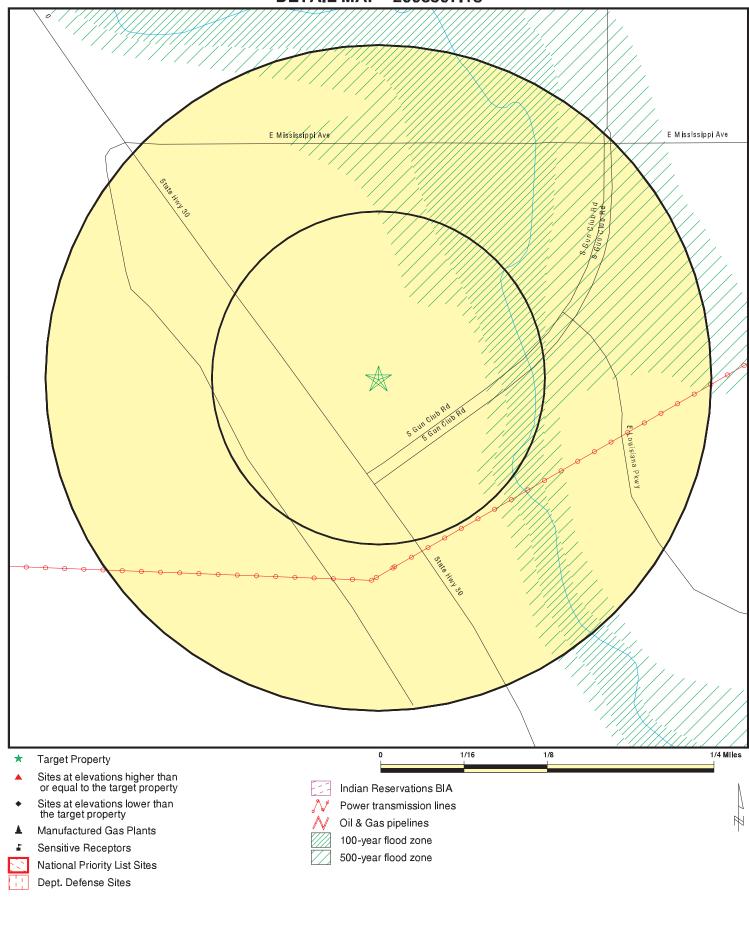
Aurora CO 80018

39.6940 / 104.7194

INQUIRY #: DATE:	
Copyriah	a 2011 EDR. Inc. © 2010 Tele Atlas Rel. 07/2009

Ron West

DETAIL MAP - 2998397.1s



SITE NAME: Murphy Creek	CLIENT: EPI - Envtl. Prop. Invest. Inc
ADDRESS: E. Mississippi Ave. / Gun Club Road	CONTACT: Ron West
Aurora CO 80018	INQUIRY #: 2998397.1s
LAT/LONG: 39.6940 / 104.7194	DATE: February 23, 2011 5:23 pm

MAP FINDINGS SUMMARY

Database	Target Property	Search Distance (Miles)	< 1/8	1/8 - 1/4	1/4 - 1/2	1/2 - 1	> 1	Total Plotted
STANDARD ENVIRONMEN	TAL RECORDS							
Federal NPL site list								
NPL Proposed NPL NPL LIENS		1.000 1.000 TP	0 0 NR	0 0 NR	0 0 NR	0 0 NR	NR NR NR	0 0 0
Federal Delisted NPL sit	te list							
Delisted NPL		1.000	0	0	0	0	NR	0
Federal CERCLIS list								
CERCLIS FEDERAL FACILITY		0.500 1.000	0 0	0 0	0 0	NR 0	NR NR	0 0
Federal CERCLIS NFRA	P site List							
CERC-NFRAP		0.500	0	0	0	NR	NR	0
Federal RCRA CORRAC	TS facilities li	ist						
CORRACTS		1.000	0	0	0	0	NR	0
Federal RCRA non-COR	RACTS TSD f	acilities list						
RCRA-TSDF		0.500	0	0	0	NR	NR	0
Federal RCRA generator	rs list							
RCRA-LQG RCRA-SQG RCRA-CESQG		0.250 0.250 0.250	0 0 0	0 0 0	NR NR NR	NR NR NR	NR NR NR	0 0 0
Federal institutional con engineering controls reg								
US ENG CONTROLS US INST CONTROL		0.500 0.500	0 0	0 0	0 0	NR NR	NR NR	0 0
Federal ERNS list								
ERNS		TP	NR	NR	NR	NR	NR	0
State- and tribal - equiva	alent CERCLIS	5						
SHWS		N/A	N/A	N/A	N/A	N/A	N/A	N/A
State and tribal landfill a solid waste disposal site								
SWF/LF		0.500	0	0	0	NR	NR	0
State and tribal leaking	storage tank l	ists						
LUST LUST TRUST LAST INDIAN LUST		0.500 0.500 0.500 0.500	0 0 0 0	0 0 0 0	0 0 0	NR NR NR NR	NR NR NR NR	0 0 0 0
State and tribal registere	ed storage tar		Ŭ	Ũ	5			2
UST		0.250	0	0	NR	NR	NR	0

MAP FINDINGS SUMMARY

Database	Target Property	Search Distance (Miles)	< 1/8	1/8 - 1/4	1/4 - 1/2	1/2 - 1	> 1	Total Plotted		
AST INDIAN UST FEMA UST		0.250 0.250 0.250	0 0 0	0 0 0	NR NR NR	NR NR NR	NR NR NR	0 0 0		
State and tribal institutional control / engineering control registries										
AUL		0.500	0	0	0	NR	NR	0		
State and tribal voluntary cleanup sites										
VCP INDIAN VCP		0.500 0.500	0 0	0 0	0 0	NR NR	NR NR	0 0		
ADDITIONAL ENVIRONMEN	NTAL RECORD	<u>s</u>								
Local Brownfield lists										
US BROWNFIELDS		0.500	0	0	0	NR	NR	0		
Local Lists of Landfill / S Waste Disposal Sites	Solid									
DEBRIS REGION 9 ODI HIST LF SWRCY INDIAN ODI		0.500 0.500 0.500 0.500 0.500	0 0 0 0	0 0 0 0	0 0 0 0	NR NR NR NR NR	NR NR NR NR NR	0 0 0 0		
Local Lists of Hazardou Contaminated Sites	s waste /									
US CDL CDL US HIST CDL		TP TP TP	NR NR NR	NR NR NR	NR NR NR	NR NR NR	NR NR NR	0 0 0		
Local Land Records										
LIENS 2 LUCIS		TP 0.500	NR 0	NR 0	NR 0	NR NR	NR NR	0 0		
Records of Emergency	Release Repo	orts								
HMIRS CO ERNS		TP TP	NR NR	NR NR	NR NR	NR NR	NR NR	0 0		
Other Ascertainable Rec	cords									
RCRA-NonGen DOT OPS DOD FUDS CONSENT ROD UMTRA MINES TRIS TSCA		0.250 TP 1.000 1.000 1.000 0.500 0.250 TP TP	0 NR 0 0 0 0 NR NR	0 NR 0 0 0 0 NR NR	NR NR 0 0 0 NR NR NR	NR NR 0 0 NR NR NR NR	NR NR NR NR NR NR NR NR	0 0 1 0 0 0 0 0 0 0		

MAP FINDINGS SUMMARY

Database	Target Property	Search Distance (Miles)	< 1/8	1/8 - 1/4	1/4 - 1/2	1/2 - 1	> 1	Total Plotted
FTTS		TP	NR	NR	NR	NR	NR	0
HIST FTTS		TP	NR	NR	NR	NR	NR	0
SSTS		TP	NR	NR	NR	NR	NR	0
ICIS		TP	NR	NR	NR	NR	NR	0
PADS		TP	NR	NR	NR	NR	NR	0
MLTS		TP	NR	NR	NR	NR	NR	0
RADINFO		TP	NR	NR	NR	NR	NR	0
FINDS RAATS		TP TP	NR NR	NR NR	NR NR	NR NR	NR NR	0 0
METHANE SITE		TP	NR	NR	NR	NR	NR	0
Methane Investigation		TP	NR	NR	NR	NR	NR	0
DRYCLEANERS		0.250	0	0	NR	NR	NR	0
NPDES		TP	NR	NR	NR	NR	NR	0
AIRS		TP	NR	NR	NR	NR	NR	õ
UMTRA		0.500	0	0	0	NR	NR	Õ
ASBESTOS		TP	NR	NR	NR	NR	NR	0
INDIAN RESERV		1.000	0	0	0	0	NR	0
SCRD DRYCLEANERS		0.500	0	0	0	NR	NR	0
COAL ASH DOE		TP	NR	NR	NR	NR	NR	0
PCB TRANSFORMER		TP	NR	NR	NR	NR	NR	0
COAL ASH EPA		0.500	0	0	0	NR	NR	0
EDR PROPRIETARY RECOR	RDS							
EDR Proprietary Records	5							
Manufactured Gas Plants		1.000	0	0	0	0	NR	0
EDR Historical Auto Statio	ns	0.250	Ő	0	NR	NR	NR	Ő
EDR Historical Cleaners		0.250	Õ	Õ	NR	NR	NR	õ
			-	-				-

NOTES:

TP = Target Property

NR = Not Requested at this Search Distance

Sites may be listed in more than one database

N/A = This State does not maintain a SHWS list. See the Federal CERCLIS list.

Map ID Direction	
Distance	
Elevation	Site

MAP FINDINGS

Database(s)

EDR ID Number EPA ID Number

DOD BUCKLEY AIR NATIONAL GUARD AF BASE

DOD CUSA131676 N/A

Region West BUCKLEY AIR NATIONAL GUAR (County), CO 1/2-1 4481 ft.

DOD:

JOD.	
Feature 1:	Army DOD
Feature 2:	Not reported
Feature 3:	Not reported
URL:	Not reported
Name 1:	Buckley Air National Guard AF Base
Name 2:	Not reported
Name 3:	Not reported
State:	CO
DOD Site:	Yes
Tile name:	COARAPAHOE

Count: 8 records.

ORPHAN SUMMARY

City	EDR ID	Site Name	Site Address	Zip	Database(s)
AURORA	91207348	CHERRY CREEK DAM PARKER RD	CHERRY CREEK DAM PARKER RD		ERNS
AURORA	91478130	CHERRY CREEK DAM & PARKER RD	CHERRY CREEK DAM & PARKER RD		ERNS
AURORA	96478130	CHERRY CREEK DAM & PARKER RD	CHERRY CREEK DAM & PARKER RD		ERNS
AURORA	8720795	CHERRY CREEK RESERVOIR	CHERRY CREEK RESERVOIR		ERNS
AURORA	1003109035	LOWRY TRAINING ANNEX NAVY DRI SITE	1/2 MILE NORTH OF EAST QUINCY	80018	CERCLIS, FINDS
AURORA	1003109045	FORMER LOWRY AFB TITAN MISSILE SIT	1 1/2 MILE EAST AND 3/4 MILE N	80018	CERCLIS, FINDS
AURORA	1012298178	WESTERLY CREEK SANITARY SEWER	MISSISSIPPI AND JAMAICA ST	80011	FINDS
AURORA	1009522588	SAND CREEK APRATMENTS	14155 MONTVIEW BLVD	80011	FTTS, HIST FTTS

To maintain currency of the following federal and state databases, EDR contacts the appropriate governmental agency on a monthly or quarterly basis, as required.

Number of Days to Update: Provides confirmation that EDR is reporting records that have been updated within 90 days from the date the government agency made the information available to the public.

STANDARD ENVIRONMENTAL RECORDS

Federal NPL site list

NPL: National Priority List

National Priorities List (Superfund). The NPL is a subset of CERCLIS and identifies over 1,200 sites for priority cleanup under the Superfund Program. NPL sites may encompass relatively large areas. As such, EDR provides polygon coverage for over 1,000 NPL site boundaries produced by EPA's Environmental Photographic Interpretation Center (EPIC) and regional EPA offices.

Date of Government Version: 12/31/2010 Date Data Arrived at EDR: 01/13/2011 Date Made Active in Reports: 01/28/2011 Number of Days to Update: 15 Source: EPA Telephone: N/A Last EDR Contact: 01/13/2011 Next Scheduled EDR Contact: 04/25/2011 Data Release Frequency: Quarterly

NPL Site Boundaries

Sources:

EPA's Environmental Photographic Interpretation Center (EPIC) Telephone: 202-564-7333

EPA Region 1 Telephone 617-918-1143

EPA Region 3 Telephone 215-814-5418

EPA Region 4 Telephone 404-562-8033

EPA Region 5 Telephone 312-886-6686

EPA Region 10 Telephone 206-553-8665

Proposed NPL: Proposed National Priority List Sites

A site that has been proposed for listing on the National Priorities List through the issuance of a proposed rule in the Federal Register. EPA then accepts public comments on the site, responds to the comments, and places on the NPL those sites that continue to meet the requirements for listing.

EPA Region 6

EPA Region 7

EPA Region 8

EPA Region 9

Telephone: 214-655-6659

Telephone: 913-551-7247

Telephone: 303-312-6774

Telephone: 415-947-4246

Date of Government Version: 12/31/2010 Date Data Arrived at EDR: 01/13/2011 Date Made Active in Reports: 01/28/2011 Number of Days to Update: 15

Source: EPA Telephone: N/A Last EDR Contact: 01/13/2011 Next Scheduled EDR Contact: 04/25/2011 Data Release Frequency: Quarterly

NPL LIENS: Federal Superfund Liens

Federal Superfund Liens. Under the authority granted the USEPA by CERCLA of 1980, the USEPA has the authority to file liens against real property in order to recover remedial action expenditures or when the property owner received notification of potential liability. USEPA compiles a listing of filed notices of Superfund Liens.

Date of Government Version: 10/15/1991 Date Data Arrived at EDR: 02/02/1994 Date Made Active in Reports: 03/30/1994 Number of Days to Update: 56 Source: EPA Telephone: 202-564-4267 Last EDR Contact: 02/14/2011 Next Scheduled EDR Contact: 05/30/2011 Data Release Frequency: No Update Planned

Federal Delisted NPL site list

DELISTED NPL: National Priority List Deletions

The National Oil and Hazardous Substances Pollution Contingency Plan (NCP) establishes the criteria that the EPA uses to delete sites from the NPL. In accordance with 40 CFR 300.425.(e), sites may be deleted from the NPL where no further response is appropriate.

Date of Government Version: 12/31/2010 Date Data Arrived at EDR: 01/13/2011 Date Made Active in Reports: 01/28/2011 Number of Days to Update: 15 Source: EPA Telephone: N/A Last EDR Contact: 01/13/2011 Next Scheduled EDR Contact: 04/25/2011 Data Release Frequency: Quarterly

Federal CERCLIS list

CERCLIS: Comprehensive Environmental Response, Compensation, and Liability Information System CERCLIS contains data on potentially hazardous waste sites that have been reported to the USEPA by states, municipalities, private companies and private persons, pursuant to Section 103 of the Comprehensive Environmental Response, Compensation, and Liability Act (CERCLA). CERCLIS contains sites which are either proposed to or on the National Priorities List (NPL) and sites which are in the screening and assessment phase for possible inclusion on the NPL.

Date of Government Version: 09/30/2010 Date Data Arrived at EDR: 10/01/2010 Date Made Active in Reports: 01/28/2011 Number of Days to Update: 119 Source: EPA Telephone: 703-412-9810 Last EDR Contact: 12/30/2010 Next Scheduled EDR Contact: 04/11/2011 Data Release Frequency: Quarterly

FEDERAL FACILITY: Federal Facility Site Information listing

A listing of National Priority List (NPL) and Base Realignment and Closure (BRAC) sites found in the Comprehensive Environmental Response, Compensation and Liability Information System (CERCLIS) Database where EPAa??s Federal Facilities Restoration and Reuse Office is involved in cleanup activities.

Date of Government Version: 12/10/2010 Date Data Arrived at EDR: 01/11/2011 Date Made Active in Reports: 02/16/2011 Number of Days to Update: 36 Source: Environmental Protection Agency Telephone: 703-603-8704 Last EDR Contact: 01/11/2011 Next Scheduled EDR Contact: 04/25/2011 Data Release Frequency: Varies

Federal CERCLIS NFRAP site List

CERCLIS-NFRAP: CERCLIS No Further Remedial Action Planned

Archived sites are sites that have been removed and archived from the inventory of CERCLIS sites. Archived status indicates that, to the best of EPA's knowledge, assessment at a site has been completed and that EPA has determined no further steps will be taken to list this site on the National Priorities List (NPL), unless information indicates this decision was not appropriate or other considerations require a recommendation for listing at a later time. This decision does not necessarily mean that there is no hazard associated with a given site; it only means that, based upon available information, the location is not judged to be a potential NPL site.

Date of Government Version: 06/23/2009 Date Data Arrived at EDR: 09/02/2009 Date Made Active in Reports: 09/21/2009 Number of Days to Update: 19 Source: EPA Telephone: 703-412-9810 Last EDR Contact: 12/01/2010 Next Scheduled EDR Contact: 03/14/2011 Data Release Frequency: Quarterly

Federal RCRA CORRACTS facilities list

CORRACTS: Corrective Action Report

CORRACTS identifies hazardous waste handlers with RCRA corrective action activity.

Date of Government Version: 05/25/2010 Date Data Arrived at EDR: 06/02/2010 Date Made Active in Reports: 10/04/2010 Number of Days to Update: 124 Source: EPA Telephone: 800-424-9346 Last EDR Contact: 02/14/2011 Next Scheduled EDR Contact: 05/30/2011 Data Release Frequency: Quarterly

Federal RCRA non-CORRACTS TSD facilities list

RCRA-TSDF: RCRA - Treatment, Storage and Disposal

RCRAInfo is EPA's comprehensive information system, providing access to data supporting the Resource Conservation and Recovery Act (RCRA) of 1976 and the Hazardous and Solid Waste Amendments (HSWA) of 1984. The database includes selective information on sites which generate, transport, store, treat and/or dispose of hazardous waste as defined by the Resource Conservation and Recovery Act (RCRA). Transporters are individuals or entities that move hazardous waste from the generator offsite to a facility that can recycle, treat, store, or dispose of the waste. TSDFs treat, store, or dispose of the waste.

Date of Government Version: 02/17/2010 Date Data Arrived at EDR: 02/19/2010 Date Made Active in Reports: 05/17/2010 Number of Days to Update: 87 Source: Environmental Protection Agency Telephone: 303-312-6149 Last EDR Contact: 01/06/2011 Next Scheduled EDR Contact: 04/18/2011 Data Release Frequency: Quarterly

Federal RCRA generators list

RCRA-LQG: RCRA - Large Quantity Generators

RCRAInfo is EPA's comprehensive information system, providing access to data supporting the Resource Conservation and Recovery Act (RCRA) of 1976 and the Hazardous and Solid Waste Amendments (HSWA) of 1984. The database includes selective information on sites which generate, transport, store, treat and/or dispose of hazardous waste as defined by the Resource Conservation and Recovery Act (RCRA). Large quantity generators (LQGs) generate over 1,000 kilograms (kg) of hazardous waste, or over 1 kg of acutely hazardous waste per month.

Date of Government Version: 02/17/2010 Date Data Arrived at EDR: 02/19/2010 Date Made Active in Reports: 05/17/2010 Number of Days to Update: 87 Source: Environmental Protection Agency Telephone: 303-312-6149 Last EDR Contact: 01/06/2011 Next Scheduled EDR Contact: 04/18/2011 Data Release Frequency: Quarterly

RCRA-SQG: RCRA - Small Quantity Generators

RCRAInfo is EPA's comprehensive information system, providing access to data supporting the Resource Conservation and Recovery Act (RCRA) of 1976 and the Hazardous and Solid Waste Amendments (HSWA) of 1984. The database includes selective information on sites which generate, transport, store, treat and/or dispose of hazardous waste as defined by the Resource Conservation and Recovery Act (RCRA). Small quantity generators (SQGs) generate between 100 kg and 1,000 kg of hazardous waste per month.

Date of Government Version: 02/17/2010 Date Data Arrived at EDR: 02/19/2010 Date Made Active in Reports: 05/17/2010 Number of Days to Update: 87 Source: Environmental Protection Agency Telephone: 303-312-6149 Last EDR Contact: 01/06/2011 Next Scheduled EDR Contact: 04/18/2011 Data Release Frequency: Quarterly

RCRA-CESQG: RCRA - Conditionally Exempt Small Quantity Generators

RCRAInfo is EPA's comprehensive information system, providing access to data supporting the Resource Conservation and Recovery Act (RCRA) of 1976 and the Hazardous and Solid Waste Amendments (HSWA) of 1984. The database includes selective information on sites which generate, transport, store, treat and/or dispose of hazardous waste as defined by the Resource Conservation and Recovery Act (RCRA). Conditionally exempt small quantity generators (CESQGs) generate less than 100 kg of hazardous waste, or less than 1 kg of acutely hazardous waste per month.

Date of Government Version: 02/17/2010 Date Data Arrived at EDR: 02/19/2010 Date Made Active in Reports: 05/17/2010 Number of Days to Update: 87 Source: Environmental Protection Agency Telephone: 303-312-6149 Last EDR Contact: 01/06/2011 Next Scheduled EDR Contact: 04/18/2011 Data Release Frequency: Varies

Federal institutional controls / engineering controls registries

US ENG CONTROLS: Engineering Controls Sites List

A listing of sites with engineering controls in place. Engineering controls include various forms of caps, building foundations, liners, and treatment methods to create pathway elimination for regulated substances to enter environmental media or effect human health.

Date of Government Version: 01/05/2011	Source: Environmental Protection Agency
Date Data Arrived at EDR: 01/14/2011	Telephone: 703-603-0695
Date Made Active in Reports: 01/28/2011	Last EDR Contact: 12/10/2010
Number of Days to Update: 14	Next Scheduled EDR Contact: 03/28/2011
	Data Release Frequency: Varies

US INST CONTROL: Sites with Institutional Controls

A listing of sites with institutional controls in place. Institutional controls include administrative measures, such as groundwater use restrictions, construction restrictions, property use restrictions, and post remediation care requirements intended to prevent exposure to contaminants remaining on site. Deed restrictions are generally required as part of the institutional controls.

Date of Government Version: 01/05/2011 Date Data Arrived at EDR: 01/14/2011 Date Made Active in Reports: 01/28/2011 Number of Days to Update: 14

Source: Environmental Protection Agency Telephone: 703-603-0695 Last EDR Contact: 12/10/2010 Next Scheduled EDR Contact: 03/28/2011 Data Release Frequency: Varies

Federal ERNS list

ERNS: Emergency Response Notification System

Emergency Response Notification System, ERNS records and stores information on reported releases of oil and hazardous substances.

Date of Government Version: 07/09/2010 Date Data Arrived at EDR: 07/09/2010 Date Made Active in Reports: 08/17/2010 Number of Days to Update: 39

Source: National Response Center, United States Coast Guard Telephone: 202-267-2180 Last EDR Contact: 01/07/2011 Next Scheduled EDR Contact: 04/18/2011 Data Release Frequency: Annually

State- and tribal - equivalent CERCLIS

SHWS: This state does not maintain a SHWS list. See the Federal CERCLIS list and Federal NPL list. State Hazardous Waste Sites. State hazardous waste site records are the states' equivalent to CERCLIS. These sites may or may not already be listed on the federal CERCLIS list. Priority sites planned for cleanup using state funds (state equivalent of Superfund) are identified along with sites where cleanup will be paid for by potentially responsible parties. Available information varies by state.

Date of Government Version: N/A Date Data Arrived at EDR: N/A Date Made Active in Reports: N/A Number of Days to Update: N/A

Source: Department of Public Health & Environment Telephone: 303-692-3300 Last EDR Contact: 02/22/2011 Next Scheduled EDR Contact: 06/06/2011 Data Release Frequency: N/A

State and tribal landfill and/or solid waste disposal site lists

SWF/LF: Solid Waste Sites & Facilities

Solid Waste Facilities/Landfill Sites. SWF/LF type records typically contain an inventory of solid waste disposal facilities or landfills in a particular state. Depending on the state, these may be active or inactive facilities or open dumps that failed to meet RCRA Subtitle D Section 4004 criteria for solid waste landfills or disposal sites.

Date of Government Version: 04/07/2010 Date Data Arrived at EDR: 05/21/2010 Date Made Active in Reports: 05/25/2010 Number of Days to Update: 4 Source: Department of Public Health & Environment Telephone: 303-692-3300 Last EDR Contact: 02/18/2011 Next Scheduled EDR Contact: 05/30/2011 Data Release Frequency: Annually

State and tribal leaking storage tank lists

LUST: Leaking Underground Storage Tank List

Leaking Underground Storage Tank Incident Reports. LUST records contain an inventory of reported leaking underground storage tank incidents. Not all states maintain these records, and the information stored varies by state.

Date of Government Version: 12/16/2010 Date Data Arrived at EDR: 12/20/2010 Date Made Active in Reports: 01/11/2011 Number of Days to Update: 22 Source: Department of Labor and Employment, Oil Inspection Section Telephone: 303-318-8521 Last EDR Contact: 12/13/2010 Next Scheduled EDR Contact: 03/28/2011 Data Release Frequency: Quarterly

TRUST: Lust Trust Sites

Reimbursement application package. The 1989 Colorado General Assembly established Colorado's Petroleum Storage Tank Fund. The Fund reimburses eligible applicants for allowable costs incurred in cleaning up petroleum contamination from underground and aboveground petroleum storage tanks, as well as for third-party liability expenses. Remediation of contamination caused by railroad or aircraft fuel is not eligible for reimbursement. The Fund satisfies federal Environmental Protection Agency financial assurance requirements. Monies in the Fund come from various sources, predominantly the state environmental surcharge imposed on all petroleum products except railroad or aircraft fuel.

Date of Government Version: 01/19/2011 Date Data Arrived at EDR: 01/19/2011 Date Made Active in Reports: 02/18/2011 Number of Days to Update: 30 Source: Department of Labor and Employment, Oil Inspection Section Telephone: 303-318-8521 Last EDR Contact: 02/22/2011 Next Scheduled EDR Contact: 04/18/2011 Data Release Frequency: Varies

LAST: Leaking Aboveground Storage Tank Listing A listing of leaking aboveground storage tank sites.

> Date of Government Version: 12/16/2010 Date Data Arrived at EDR: 12/17/2010 Date Made Active in Reports: 01/11/2011 Number of Days to Update: 25

Source: Department of Labor & Employment Telephone: 303-318-8525 Last EDR Contact: 02/14/2011 Next Scheduled EDR Contact: 04/25/2011 Data Release Frequency: Varies

INDIAN LUST R9: Leaking Underground Storage Tanks on Indian Land LUSTs on Indian land in Arizona, California, New Mexico and Nevada

Date of Government Version: 11/19/2010 Date Data Arrived at EDR: 11/19/2010 Date Made Active in Reports: 01/28/2011 Number of Days to Update: 70 Source: Environmental Protection Agency Telephone: 415-972-3372 Last EDR Contact: 01/31/2011 Next Scheduled EDR Contact: 05/16/2011 Data Release Frequency: Quarterly

INDIAN LUST R4: Leaking Underground Storage Tanks on Indian Land LUSTs on Indian land in Florida, Mississippi and North Carolina.

Date of Government Version: 08/27/2010Source: EDate Data Arrived at EDR: 08/30/2010TelephoneDate Made Active in Reports: 10/04/2010Last EDRNumber of Days to Update: 35Next Sche

Source: EPA Region 4 Telephone: 404-562-8677 Last EDR Contact: 02/16/2011 Next Scheduled EDR Contact: 05/16/2011 Data Release Frequency: Semi-Annually

INDIAN LUST R10: Leaking Underground Storage Tanks on Indian Land LUSTs on Indian land in Alaska, Idaho, Oregon and Washington.		
Date of Government Version: 11/12/2010 Date Data Arrived at EDR: 11/12/2010 Date Made Active in Reports: 01/28/2011 Number of Days to Update: 77	Source: EPA Region 10 Telephone: 206-553-2857 Last EDR Contact: 01/31/2011 Next Scheduled EDR Contact: 05/16/2011 Data Release Frequency: Quarterly	
INDIAN LUST R1: Leaking Underground Storage Tanks on Indian Land A listing of leaking underground storage tank locations on Indian Land.		
Date of Government Version: 09/01/2010 Date Data Arrived at EDR: 11/05/2010 Date Made Active in Reports: 01/28/2011 Number of Days to Update: 84	Source: EPA Region 1 Telephone: 617-918-1313 Last EDR Contact: 02/03/2011 Next Scheduled EDR Contact: 05/16/2011 Data Release Frequency: Varies	
INDIAN LUST R6: Leaking Underground Storage LUSTs on Indian land in New Mexico and Ok		
Date of Government Version: 11/04/2010 Date Data Arrived at EDR: 11/05/2010 Date Made Active in Reports: 01/28/2011 Number of Days to Update: 84	Source: EPA Region 6 Telephone: 214-665-6597 Last EDR Contact: 01/31/2011 Next Scheduled EDR Contact: 05/16/2011 Data Release Frequency: Varies	
INDIAN LUST R7: Leaking Underground Storage LUSTs on Indian land in Iowa, Kansas, and N		
Date of Government Version: 11/04/2009 Date Data Arrived at EDR: 05/04/2010 Date Made Active in Reports: 07/07/2010 Number of Days to Update: 64	Source: EPA Region 7 Telephone: 913-551-7003 Last EDR Contact: 05/04/2010 Next Scheduled EDR Contact: 05/16/2011 Data Release Frequency: Varies	
INDIAN LUST R8: Leaking Underground Storage Tanks on Indian Land LUSTs on Indian land in Colorado, Montana, North Dakota, South Dakota, Utah and Wyoming.		
Date of Government Version: 11/16/2010 Date Data Arrived at EDR: 11/19/2010 Date Made Active in Reports: 01/28/2011 Number of Days to Update: 70	Source: EPA Region 8 Telephone: 303-312-6271 Last EDR Contact: 01/31/2011 Next Scheduled EDR Contact: 05/16/2011 Data Release Frequency: Quarterly	
State and tribal registered storage tank lists		
	I's are regulated under Subtitle I of the Resource Conservation and Recovery state department responsible for administering the UST program. Available	
Date of Government Version: 12/16/2010 Date Data Arrived at EDR: 12/17/2010 Date Made Active in Reports: 01/06/2011 Number of Days to Update: 20	Source: Department of Labor and Employment, Oil Inspection Section Telephone: 303-318-8521 Last EDR Contact: 12/13/2010 Next Scheduled EDR Contact: 03/28/2011 Data Release Frequency: Quarterly	

AST: Aboveground Tank List Aboveground storage tank locations.

Iand in EPA Region 10 (Alaska, Idaho, Oregon, Washington, and Tribal IDate of Government Version: 11/12/2010Source: EPA Region 10Date Data Arrived at EDR: 11/12/2010Telephone: 206-553-28Date Made Active in Reports: 01/28/2011Last EDR Contact: 01/3Number of Days to Update: 77Next Scheduled EDR CoINDIAN UST R1: Underground Storage Tanks on Indian LandThe Indian Underground Storage Tank (UST) database provides informaland in EPA Region 1 (Connecticut, Maine, Massachusetts, New Hamps Nations).Date of Government Version: 09/01/2010Source: EPA, Region 1	857 1/2011 ontact: 05/16/2011 y: Quarterly ation about underground storage tanks on Indian shire, Rhode Island, Vermont and ten Tribal
Date of Government Version: 11/12/2010 Source: EPA Region 10 Date Data Arrived at EDR: 11/12/2010 Telephone: 206-553-28 Date Made Active in Reports: 01/28/2011 Last EDR Contact: 01/37 Number of Days to Update: 77 Next Scheduled EDR Co INDIAN UST R1: Underground Storage Tanks on Indian Land The Indian Underground Storage Tank (UST) database provides informal Iand in EPA Region 1 (Connecticut, Maine, Massachusetts, New Hamps	957 1/2011 ontact: 05/16/2011 y: Quarterly ation about underground storage tanks on Indian
Date of Government Version: 11/12/2010Source: EPA Region 10Date Data Arrived at EDR: 11/12/2010Telephone: 206-553-28Date Made Active in Reports: 01/28/2011Last EDR Contact: 01/3	857 1/2011
land in EDA Degion 10 (Alaska Idaha Oragon Washington and Tribal I	Nations).
INDIAN UST R10: Underground Storage Tanks on Indian Land The Indian Underground Storage Tank (UST) database provides informa	ation about underground storage tanks on Indian
Iand in EPA Region 7 (Iowa, Kansas, Missouri, Nebraska, and 9 Tribal NDate of Government Version: 11/01/2010Source: EPA Region 7Date Data Arrived at EDR: 12/02/2010Telephone: 913-551-70Date Made Active in Reports: 01/28/2011Last EDR Contact: 02/02Number of Days to Update: 57Next Scheduled EDR CoData Release FrequenceData Release Frequence	003 3/2011 ontact: 05/16/2011
Data Release Frequency INDIAN UST R7: Underground Storage Tanks on Indian Land The Indian Underground Storage Tank (UST) database provides informa	ation about underground storage tanks on Indian
Date Made Active in Reports: 01/06/2011 Last EDR Contact: 12/13 Number of Days to Update: 20 Next Scheduled EDR Contact: 12/13	

Date of Government Version: 11/19/2010 Date Data Arrived at EDR: 11/19/2010 Date Made Active in Reports: 01/28/2011 Number of Days to Update: 70 Source: EPA Region 9 Telephone: 415-972-3368 Last EDR Contact: 01/31/2011 Next Scheduled EDR Contact: 05/16/2011 Data Release Frequency: Quarterly

INDIAN UST R6: Underground Storage Tanks on Indian Land

The Indian Underground Storage Tank (UST) database provides information about underground storage tanks on Indian land in EPA Region 6 (Louisiana, Arkansas, Oklahoma, New Mexico, Texas and 65 Tribes).

Date of Government Version: 11/10/2010 Date Data Arrived at EDR: 12/01/2010 Date Made Active in Reports: 01/28/2011 Number of Days to Update: 58 Source: EPA Region 6 Telephone: 214-665-7591 Last EDR Contact: 01/31/2011 Next Scheduled EDR Contact: 05/16/2011 Data Release Frequency: Semi-Annually

INDIAN UST R5: Underground Storage Tanks on Indian Land

The Indian Underground Storage Tank (UST) database provides information about underground storage tanks on Indian land in EPA Region 5 (Michigan, Minnesota and Wisconsin and Tribal Nations).

Date of Government Version: 02/11/2010	Source: EPA Region 5
Date Data Arrived at EDR: 02/11/2010	Telephone: 312-886-6136
Date Made Active in Reports: 04/12/2010	Last EDR Contact: 01/31/2011
Number of Days to Update: 60	Next Scheduled EDR Contact: 05/16/2011
	Data Release Frequency: Varies

FEMA UST: Underground Storage Tank Listing

A listing of all FEMA owned underground storage tanks.

Date of Government Version: 01/01/2010	Source: FEMA
Date Data Arrived at EDR: 02/16/2010	Telephone: 202-646-5797
Date Made Active in Reports: 04/12/2010	Last EDR Contact: 01/17/2011
Number of Days to Update: 55	Next Scheduled EDR Contact: 05/02/2011
	Data Release Frequency: Varies

State and tribal institutional control / engineering control registries

AUL: Environmental Real Covenants List

Activity and use limitations include both engineering controls and institutional controls. The Colorado Department of Public Health and Environment to approve requests to restrict the future use of a property using an enforceable agreement called an environmental real covenant. When a contaminated site is not cleaned up completely, land use restrictions may be used to ensure that the selected cleanup remedy is adequately protective of human health and the environment.

Date of Government Version: 09/27/2010	Source: Department of Public Health & Environment
Date Data Arrived at EDR: 09/28/2010	Telephone: 303-692-3331
Date Made Active in Reports: 10/26/2010	Last EDR Contact: 02/22/2011
Number of Days to Update: 28	Next Scheduled EDR Contact: 05/23/2011
	Data Release Frequency: Varies

State and tribal voluntary cleanup sites

INDIAN VCP R7: Voluntary Cleanup Priority Lisitng

A listing of voluntary cleanup priority sites located on Indian Land located in Region 7.

Date of Government Version: 03/20/2008	Source: EPA, Region 7
Date Data Arrived at EDR: 04/22/2008	Telephone: 913-551-7365
Date Made Active in Reports: 05/19/2008	Last EDR Contact: 04/20/2009
Number of Days to Update: 27	Next Scheduled EDR Contact: 07/20/2009
	Data Release Frequency: Varies

VCP: Voluntary Cleanup & Redevelopment Act Application Tracking Report

The Voluntary Cleanup and Redevelopment Act is intended to permit and encourage voluntary cleanups by providing a method to determine clean-up responsibilities in planning the reuse of property. The VCRA was intended for sites which were not covered by existing regulatory programs.

Date of Government Version: 11/11/2010	Source: Department of Public Health and Environmental
Date Data Arrived at EDR: 01/20/2011	Telephone: 303-692-3331
Date Made Active in Reports: 02/17/2011	Last EDR Contact: 01/17/2011
Number of Days to Update: 28	Next Scheduled EDR Contact: 05/02/2011
	Data Release Frequency: Semi-Annually

INDIAN VCP R1: Voluntary Cleanup Priority Listing

A listing of voluntary cleanup priority sites located on Indian Land located in Region 1.

Date of Government Version: 04/02/2008	Source: EPA, Region 1
Date Data Arrived at EDR: 04/22/2008	Telephone: 617-918-1102
Date Made Active in Reports: 05/19/2008	Last EDR Contact: 01/05/2010
Number of Days to Update: 27	Next Scheduled EDR Contact: 04/18/2011
	Data Release Frequency: Varies

ADDITIONAL ENVIRONMENTAL RECORDS

Local Brownfield lists

US BROWNFIELDS: A Listing of Brownfields Sites

Included in the listing are brownfields properties addresses by Cooperative Agreement Recipients and brownfields properties addressed by Targeted Brownfields Assessments. Targeted Brownfields Assessments-EPA's Targeted Brownfields Assessments (TBA) program is designed to help states, tribes, and municipalities--especially those without EPA Brownfields Assessment Demonstration Pilots--minimize the uncertainties of contamination often associated with brownfields. Under the TBA program, EPA provides funding and/or technical assistance for environmental assessments at brownfields sites throughout the country. Targeted Brownfields Assessments supplement and work with other efforts under EPA's Brownfields Initiative to promote cleanup and redevelopment of brownfields. Cooperative Agreement Recipients-States, political subdivisions, territories, and Indian tribes become Brownfields Cleanup Revolving Loan Fund (BCRLF) cooperative agreement recipients when they enter into BCRLF cooperative agreements with the U.S. EPA. EPA selects BCRLF cooperative agreement recipients based on a proposal and application process. BCRLF cooperative agreement recipients must use EPA funds provided through BCRLF cooperative agreement for specified brownfields-related cleanup activities.

Date of Government Version: 06/24/2010 Date Data Arrived at EDR: 06/25/2010 Date Made Active in Reports: 08/17/2010 Number of Days to Update: 53

Source: Environmental Protection Agency Telephone: 202-566-2777 Last EDR Contact: 12/30/2010 Next Scheduled EDR Contact: 04/11/2011 Data Release Frequency: Semi-Annually

Local Lists of Landfill / Solid Waste Disposal Sites

ODI: Open Dump Inventory

An open dump is defined as a disposal facility that does not comply with one or more of the Part 257 or Part 258 Subtitle D Criteria.

Date of Government Version: 06/30/1985
Date Data Arrived at EDR: 08/09/2004
Date Made Active in Reports: 09/17/2004
Number of Days to Update: 39

Source: Environmental Protection Agency Telephone: 800-424-9346 Last EDR Contact: 06/09/2004 Next Scheduled EDR Contact: N/A Data Release Frequency: No Update Planned

DEBRIS REGION 9: Torres Martinez Reservation Illegal Dump Site Locations

A listing of illegal dump sites location on the Torres Martinez Indian Reservation located in eastern Riverside County and northern Imperial County, California.

Date of Government Version: 01/12/2009 Date Data Arrived at EDR: 05/07/2009 Date Made Active in Reports: 09/21/2009 Number of Days to Update: 137 Source: EPA, Region 9 Telephone: 415-947-4219 Last EDR Contact: 12/22/2010 Next Scheduled EDR Contact: 04/11/2011 Data Release Frequency: No Update Planned

SWRCY: Registered Recyclers Listing

Н

A listing of registered recycler locations in the state of Colorado.

Date of Government Version: 11/16/2010 Date Data Arrived at EDR: 11/17/2010 Date Made Active in Reports: 12/01/2010 Number of Days to Update: 14	Source: Department of Public Health & Environment Telephone: 303-692-3337 Last EDR Contact: 02/14/2011 Next Scheduled EDR Contact: 05/30/2011 Data Release Frequency: Varies
HISTORICAL LANDFILL: Historical Landfill List Abandoned/Inactive Landfills.	
Date of Government Version: 01/31/1993 Date Data Arrived at EDR: 04/24/1994 Date Made Active in Reports: 05/30/1994 Number of Days to Update: 36	Source: Department of Public Health & Environment Telephone: 303-692-3300 Last EDR Contact: 09/05/1996 Next Scheduled EDR Contact: N/A Data Release Frequency: No Update Planned
INDIAN ODI: Report on the Status of Open Dumps	on Indian Lands

INDIAN ODI: Report on the Status of Open Dumps on Indian Lands Location of open dumps on Indian land.

Date of Government Version: 12/31/1998 Date Data Arrived at EDR: 12/03/2007 Date Made Active in Reports: 01/24/2008 Number of Days to Update: 52 Source: Environmental Protection Agency Telephone: 703-308-8245 Last EDR Contact: 02/08/2011 Next Scheduled EDR Contact: 05/23/2011 Data Release Frequency: Varies

Local Lists of Hazardous waste / Contaminated Sites

US CDL: Clandestine Drug Labs

A listing of clandestine drug lab locations. The U.S. Department of Justice ("the Department") provides this web site as a public service. It contains addresses of some locations where law enforcement agencies reported they found chemicals or other items that indicated the presence of either clandestine drug laboratories or dumpsites. In most cases, the source of the entries is not the Department, and the Department has not verified the entry and does not guarantee its accuracy. Members of the public must verify the accuracy of all entries by, for example, contacting local law enforcement and local health departments.

Date of Government Version: 12/03/2010 Date Data Arrived at EDR: 12/30/2010 Date Made Active in Reports: 02/16/2011 Number of Days to Update: 48 Source: Drug Enforcement Administration Telephone: 202-307-1000 Last EDR Contact: 12/08/2010 Next Scheduled EDR Contact: 03/21/2011 Data Release Frequency: Quarterly

CDL: Meth Lab Locations

Meth lab locations that were reported to the Department of Public Health & Environment.

Date of Government Version: 01/09/2011	Source: Department of Public Health and Environment
Date Data Arrived at EDR: 01/11/2011	Telephone: 303-692-3023
Date Made Active in Reports: 02/17/2011	Last EDR Contact: 01/10/2011
Number of Days to Update: 37	Next Scheduled EDR Contact: 04/25/2011
	Data Release Frequency: Quarterly

US HIST CDL: National Clandestine Laboratory Register

A listing of clandestine drug lab locations. The U.S. Department of Justice ("the Department") provides this web site as a public service. It contains addresses of some locations where law enforcement agencies reported they found chemicals or other items that indicated the presence of either clandestine drug laboratories or dumpsites. In most cases, the source of the entries is not the Department, and the Department has not verified the entry and does not guarantee its accuracy. Members of the public must verify the accuracy of all entries by, for example, contacting local law enforcement and local health departments.

Date of Government Version: 09/01/2007 Date Data Arrived at EDR: 11/19/2008 Date Made Active in Reports: 03/30/2009 Number of Days to Update: 131

Source: Drug Enforcement Administration Telephone: 202-307-1000 Last EDR Contact: 03/23/2009 Next Scheduled EDR Contact: 06/22/2009 Data Release Frequency: No Update Planned

Local Land Records

LIENS 2: CERCLA Lien Information

A Federal CERCLA ('Superfund') lien can exist by operation of law at any site or property at which EPA has spent Superfund monies. These monies are spent to investigate and address releases and threatened releases of contamination. CERCLIS provides information as to the identity of these sites and properties.

Date of Government Version: 11/09/2010	Source: Environmental Protection Agency
Date Data Arrived at EDR: 11/16/2010	Telephone: 202-564-6023
Date Made Active in Reports: 02/16/2011	Last EDR Contact: 01/31/2011
Number of Days to Update: 92	Next Scheduled EDR Contact: 05/16/2011
	Data Release Frequency: Varies

LUCIS: Land Use Control Information System

LUCIS contains records of land use control information pertaining to the former Navy Base Realignment and Closure properties.

Date of Government Version: 12/09/2005 Date Data Arrived at EDR: 12/11/2006 Date Made Active in Reports: 01/11/2007 Number of Days to Update: 31

Source: Department of the Navy Telephone: 843-820-7326 Last EDR Contact: 02/22/2011 Next Scheduled EDR Contact: 06/06/2011 Data Release Frequency: Varies

Records of Emergency Release Reports

HMIRS: Hazardous Materials Information Reporting System

Hazardous Materials Incident Report System. HMIRS contains hazardous material spill incidents reported to DOT.

Date of Government Version: 04/06/2010 Date Data Arrived at EDR: 04/07/2010 Date Made Active in Reports: 05/27/2010 Number of Days to Update: 50	Source: U.S. Department of Transportation Telephone: 202-366-4555 Last EDR Contact: 01/05/2011 Next Scheduled EDR Contact: 04/18/2011 Data Release Frequency: Annually
CO ERNS: Spills Database State reported spills.	
Date of Government Version: 01/09/2011 Date Data Arrived at EDR: 01/11/2011 Date Made Active in Reports: 02/17/2011 Number of Days to Update: 37	Source: Department of Public Health and Environmental Telephone: 303-692-2000 Last EDR Contact: 01/10/2011 Next Scheduled EDR Contact: 04/25/2011 Data Release Frequency: Quarterly

Other Ascertainable Records

RCRA-NonGen: RCRA - Non Generators

RCRAInfo is EPA's comprehensive information system, providing access to data supporting the Resource Conservation and Recovery Act (RCRA) of 1976 and the Hazardous and Solid Waste Amendments (HSWA) of 1984. The database includes selective information on sites which generate, transport, store, treat and/or dispose of hazardous waste as defined by the Resource Conservation and Recovery Act (RCRA). Non-Generators do not presently generate hazardous waste.

Date of Government Version: 02/17/2010 Date Data Arrived at EDR: 02/19/2010 Date Made Active in Reports: 05/17/2010 Number of Days to Update: 87

Source: Environmental Protection Agency Telephone: 303-312-6149 Last EDR Contact: 01/06/2011 Next Scheduled EDR Contact: 04/18/2011 Data Release Frequency: Varies

DOT OPS: Incident and Accident Data Department of Transporation, Office of Pipeline Safety Incident and Accident data. Date of Government Version: 01/12/2010 Source: Department of Transporation, Office of Pipeline Safety Date Data Arrived at EDR: 02/09/2010 Telephone: 202-366-4595 Date Made Active in Reports: 04/12/2010 Last EDR Contact: 02/11/2011 Number of Days to Update: 62 Next Scheduled EDR Contact: 05/23/2011 Data Release Frequency: Varies DOD: Department of Defense Sites This data set consists of federally owned or administered lands, administered by the Department of Defense, that have any area equal to or greater than 640 acres of the United States, Puerto Rico, and the U.S. Virgin Islands. Source: USGS Date of Government Version: 12/31/2005 Telephone: 703-692-8801 Date Data Arrived at EDR: 11/10/2006 Date Made Active in Reports: 01/11/2007 Last EDR Contact: 01/21/2011 Next Scheduled EDR Contact: 05/02/2011 Number of Days to Update: 62 Data Release Frequency: Semi-Annually FUDS: Formerly Used Defense Sites The listing includes locations of Formerly Used Defense Sites properties where the US Army Corps of Engineers is actively working or will take necessary cleanup actions. Date of Government Version: 12/31/2009 Source: U.S. Army Corps of Engineers Date Data Arrived at EDR: 08/12/2010 Telephone: 202-528-4285 Date Made Active in Reports: 12/02/2010 Last EDR Contact: 12/13/2010 Number of Days to Update: 112 Next Scheduled EDR Contact: 03/28/2011 Data Release Frequency: Varies CONSENT: Superfund (CERCLA) Consent Decrees Major legal settlements that establish responsibility and standards for cleanup at NPL (Superfund) sites. Released periodically by United States District Courts after settlement by parties to litigation matters. Date of Government Version: 10/01/2010 Source: Department of Justice, Consent Decree Library Date Data Arrived at EDR: 10/29/2010 **Telephone:** Varies Date Made Active in Reports: 01/28/2011 Last EDR Contact: 01/03/2011 Number of Days to Update: 91 Next Scheduled EDR Contact: 04/18/2011 Data Release Frequency: Varies ROD: Records Of Decision Record of Decision. ROD documents mandate a permanent remedy at an NPL (Superfund) site containing technical and health information to aid in the cleanup. Date of Government Version: 06/01/2010 Source: EPA Date Data Arrived at EDR: 06/16/2010 Telephone: 703-416-0223 Date Made Active in Reports: 08/17/2010 Last EDR Contact: 02/03/2011 Number of Days to Update: 62 Next Scheduled EDR Contact: 03/28/2011 Data Release Frequency: Annually UMTRA: Uranium Mill Tailings Sites Uranium ore was mined by private companies for federal government use in national defense programs. When the mills shut down, large piles of the sand-like material (mill tailings) remain after uranium has been extracted from the ore. Levels of human exposure to radioactive materials from the piles are low; however, in some cases tailings were used as construction materials before the potential health hazards of the tailings were recognized. Date of Government Version: 09/14/2010 Source: Department of Energy

Date of Government Version: 09/14/2010SourceDate Data Arrived at EDR: 10/21/2010TelepDate Made Active in Reports: 01/28/2011Last ENumber of Days to Update: 99Next S

Source: Department of Energy Telephone: 505-845-0011 Last EDR Contact: 11/29/2010 Next Scheduled EDR Contact: 03/14/2011 Data Release Frequency: Varies

MINES: Mines Master Index File Contains all mine identification numbers issued for mines active or opened since 1971. The data also includes violation information. Date of Government Version: 08/04/2010 Source: Department of Labor, Mine Safety and Health Administration Date Data Arrived at EDR: 09/09/2010 Telephone: 303-231-5959 Last EDR Contact: 12/29/2010 Date Made Active in Reports: 12/02/2010 Next Scheduled EDR Contact: 03/21/2011 Number of Days to Update: 84 Data Release Frequency: Semi-Annually TRIS: Toxic Chemical Release Inventory System Toxic Release Inventory System. TRIS identifies facilities which release toxic chemicals to the air, water and land in reportable quantities under SARA Title III Section 313. Date of Government Version: 12/31/2008 Source: EPA Date Data Arrived at EDR: 01/13/2010 Telephone: 202-566-0250 Last EDR Contact: 12/17/2010 Date Made Active in Reports: 02/18/2010 Number of Days to Update: 36 Next Scheduled EDR Contact: 03/14/2011 Data Release Frequency: Annually TSCA: Toxic Substances Control Act Toxic Substances Control Act. TSCA identifies manufacturers and importers of chemical substances included on the TSCA Chemical Substance Inventory list. It includes data on the production volume of these substances by plant site. Date of Government Version: 12/31/2006 Source: EPA Date Data Arrived at EDR: 09/29/2010 Telephone: 202-260-5521 Date Made Active in Reports: 12/02/2010 Last EDR Contact: 12/29/2010 Number of Days to Update: 64 Next Scheduled EDR Contact: 04/11/2011 Data Release Frequency: Every 4 Years FTTS: FIFRA/ TSCA Tracking System - FIFRA (Federal Insecticide, Fungicide, & Rodenticide Act)/TSCA (Toxic Substances Control Act) FTTS tracks administrative cases and pesticide enforcement actions and compliance activities related to FIFRA, TSCA and EPCRA (Emergency Planning and Community Right-to-Know Act). To maintain currency, EDR contacts the

Agency on a guarterly basis.

Date of Government Version: 04/09/2009Source: EPA/Office of Prevention, Pesticides and Toxic SubstancesDate Data Arrived at EDR: 04/16/2009Telephone: 202-566-1667Date Made Active in Reports: 05/11/2009Last EDR Contact: 11/29/2010Number of Days to Update: 25Next Scheduled EDR Contact: 03/14/2011Data Release Frequency: Quarterly

FTTS INSP: FIFRA/ TSCA Tracking System - FIFRA (Federal Insecticide, Fungicide, & Rodenticide Act)/TSCA (Toxic Substances Control Act) A listing of FIFRA/TSCA Tracking System (FTTS) inspections and enforcements.

Source: EPA
Telephone: 202-566-1667
Last EDR Contact: 11/29/2010
Next Scheduled EDR Contact: 03/14/2011
Data Release Frequency: Quarterly

HIST FTTS: FIFRA/TSCA Tracking System Administrative Case Listing

A complete administrative case listing from the FIFRA/TSCA Tracking System (FTTS) for all ten EPA regions. The information was obtained from the National Compliance Database (NCDB). NCDB supports the implementation of FIFRA (Federal Insecticide, Fungicide, and Rodenticide Act) and TSCA (Toxic Substances Control Act). Some EPA regions are now closing out records. Because of that, and the fact that some EPA regions are not providing EPA Headquarters with updated records, it was decided to create a HIST FTTS database. It included records that may not be included in the newer FTTS database updates. This database is no longer updated.

Date of Government Version: 10/19/2006 Date Data Arrived at EDR: 03/01/2007 Date Made Active in Reports: 04/10/2007 Number of Days to Update: 40 Source: Environmental Protection Agency Telephone: 202-564-2501 Last EDR Contact: 12/17/2007 Next Scheduled EDR Contact: 03/17/2008 Data Release Frequency: No Update Planned

HIST FTTS INSP: FIFRA/TSCA Tracking System Inspection & Enforcement Case Listing A complete inspection and enforcement case listing from the FIFRA/TSCA Tracking System (FTTS) for all ten EPA regions. The information was obtained from the National Compliance Database (NCDB). NCDB supports the implementation of FIFRA (Federal Insecticide, Fungicide, and Rodenticide Act) and TSCA (Toxic Substances Control Act). Some EPA regions are now closing out records. Because of that, and the fact that some EPA regions are not providing EPA Headquarters with updated records, it was decided to create a HIST FTTS database. It included records that may not be included in the newer FTTS database updates. This database is no longer updated.

Date of Government Version: 10/19/2006	Source: Environmental Protection Agency
Date Data Arrived at EDR: 03/01/2007	Telephone: 202-564-2501
Date Made Active in Reports: 04/10/2007	Last EDR Contact: 12/17/2008
Number of Days to Update: 40	Next Scheduled EDR Contact: 03/17/2008
	Data Release Frequency: No Update Planned

SSTS: Section 7 Tracking Systems

Section 7 of the Federal Insecticide, Fungicide and Rodenticide Act, as amended (92 Stat. 829) requires all registered pesticide-producing establishments to submit a report to the Environmental Protection Agency by March 1st each year. Each establishment must report the types and amounts of pesticides, active ingredients and devices being produced, and those having been produced and sold or distributed in the past year.

Date of Government Version: 12/31/2008
Date Data Arrived at EDR: 01/06/2010
Date Made Active in Reports: 02/10/2010
Number of Days to Update: 35

Source: EPA Telephone: 202-564-4203 Last EDR Contact: 01/31/2011 Next Scheduled EDR Contact: 05/16/2011 Data Release Frequency: Annually

ICIS: Integrated Compliance Information System

The Integrated Compliance Information System (ICIS) supports the information needs of the national enforcement and compliance program as well as the unique needs of the National Pollutant Discharge Elimination System (NPDES) program.

Date of Government Version: 04/24/2010 Date Data Arrived at EDR: 04/29/2010 Date Made Active in Reports: 05/17/2010 Number of Days to Update: 18 Source: Environmental Protection Agency Telephone: 202-564-5088 Last EDR Contact: 12/23/2010 Next Scheduled EDR Contact: 04/11/2011 Data Release Frequency: Quarterly

PADS: PCB Activity Database System

PCB Activity Database. PADS Identifies generators, transporters, commercial storers and/or brokers and disposers of PCB's who are required to notify the EPA of such activities.

Date of Government Version: 11/01/2010
Date Data Arrived at EDR: 11/10/2010
Date Made Active in Reports: 02/16/2011
Number of Days to Update: 98

Source: EPA Telephone: 202-566-0500 Last EDR Contact: 01/21/2011 Next Scheduled EDR Contact: 05/02/2011 Data Release Frequency: Annually

MLTS: Material Licensing Tracking System

MLTS is maintained by the Nuclear Regulatory Commission and contains a list of approximately 8,100 sites which possess or use radioactive materials and which are subject to NRC licensing requirements. To maintain currency, EDR contacts the Agency on a quarterly basis.

Date of Government Version: 03/18/2010 Date Data Arrived at EDR: 04/06/2010 Date Made Active in Reports: 05/27/2010 Number of Days to Update: 51 Source: Nuclear Regulatory Commission Telephone: 301-415-7169 Last EDR Contact: 12/13/2010 Next Scheduled EDR Contact: 03/28/2011 Data Release Frequency: Quarterly

RADINFO: Radiation Information Database

The Radiation Information Database (RADINFO) contains information about facilities that are regulated by U.S. Environmental Protection Agency (EPA) regulations for radiation and radioactivity.

Date of Government Version: 01/11/2011SourDate Data Arrived at EDR: 01/13/2011TelepDate Made Active in Reports: 02/16/2011LastNumber of Days to Update: 34Next

Source: Environmental Protection Agency Telephone: 202-343-9775 Last EDR Contact: 01/13/2011 Next Scheduled EDR Contact: 04/25/2011 Data Release Frequency: Quarterly

FINDS: Facility Index System/Facility Registry System

Facility Index System. FINDS contains both facility information and 'pointers' to other sources that contain more detail. EDR includes the following FINDS databases in this report: PCS (Permit Compliance System), AIRS (Aerometric Information Retrieval System), DOCKET (Enforcement Docket used to manage and track information on civil judicial enforcement cases for all environmental statutes), FURS (Federal Underground Injection Control), C-DOCKET (Criminal Docket System used to track criminal enforcement actions for all environmental statutes), FFIS (Federal Facilities Information System), STATE (State Environmental Laws and Statutes), and PADS (PCB Activity Data System).

Date of Government Version: 04/14/2010 Date Data Arrived at EDR: 04/16/2010 Date Made Active in Reports: 05/27/2010 Number of Days to Update: 41 Source: EPA Telephone: (303) 312-6312 Last EDR Contact: 12/10/2010 Next Scheduled EDR Contact: 03/28/2011 Data Release Frequency: Quarterly

RAATS: RCRA Administrative Action Tracking System

RCRA Administration Action Tracking System. RAATS contains records based on enforcement actions issued under RCRA pertaining to major violators and includes administrative and civil actions brought by the EPA. For administration actions after September 30, 1995, data entry in the RAATS database was discontinued. EPA will retain a copy of the database for historical records. It was necessary to terminate RAATS because a decrease in agency resources made it impossible to continue to update the information contained in the database.

Date of Government Version: 04/17/1995 Date Data Arrived at EDR: 07/03/1995 Date Made Active in Reports: 08/07/1995 Number of Days to Update: 35 Source: EPA Telephone: 202-564-4104 Last EDR Contact: 06/02/2008 Next Scheduled EDR Contact: 09/01/2008 Data Release Frequency: No Update Planned

BRS: Biennial Reporting System

The Biennial Reporting System is a national system administered by the EPA that collects data on the generation and management of hazardous waste. BRS captures detailed data from two groups: Large Quantity Generators (LQG) and Treatment, Storage, and Disposal Facilities.

Date of Government Version: 12/31/2007SDate Data Arrived at EDR: 02/25/2010DDate Made Active in Reports: 05/12/2010DNumber of Days to Update: 76D

Source: EPA/NTIS Telephone: 800-424-9346 Last EDR Contact: 11/30/2010 Next Scheduled EDR Contact: 03/07/2011 Data Release Frequency: Biennially

METHANE SITE: Methane Site Investigations - Jefferson County 1980

The objectives of the study are to define as closely as possible the boundaries of methane producing solid waste landfills.

Date of Government Version: 12/31/1980 Date Data Arrived at EDR: 02/13/1995 Date Made Active in Reports: 04/04/1995 Number of Days to Update: 50 Source: Jefferson County Health Department Telephone: 303-239-7175 Last EDR Contact: 01/27/1995 Next Scheduled EDR Contact: N/A Data Release Frequency: No Update Planned

METHANE INVESTIGATION: Methane Gas & Swamp Findings

The primary objective of this study was to assess methane gas related hazards at selected landfill sites in Colorado. These sites were selected by the Colorado Department of Health following evaluation of responses received from County and Municipal agencies about completed and existing landfills within their jurisdiction.

Date of Government Version: 03/15/1979 Date Data Arrived at EDR: 02/13/1995 Date Made Active in Reports: 04/04/1995 Number of Days to Update: 50

Source: Department of Health Telephone: 303-640-3335 Last EDR Contact: 01/27/1995 Next Scheduled EDR Contact: N/A Data Release Frequency: No Update Planned

DRYCLEANERS: Drycleaner Facilities A listing of drycleaning facilities.

> Date of Government Version: 12/12/2010 Date Data Arrived at EDR: 12/17/2010 Date Made Active in Reports: 01/11/2011 Number of Days to Update: 25

Source: Department of Public Health & Environment Telephone: 303-692-3213 Last EDR Contact: 12/13/2010 Next Scheduled EDR Contact: 03/28/2011 Data Release Frequency: Varies

NPDES: Permitted Facility Listing

A listing of permitted facilities from the Water Quality Control Division.

Date of Government Version: 10/31/2010 Source: Department of Public Health & Environment Date Data Arrived at EDR: 11/10/2010 Telephone: 303-692-3611 Date Made Active in Reports: 12/01/2010 Last EDR Contact: 02/07/2011 Number of Days to Update: 21 Next Scheduled EDR Contact: 05/23/2011 Data Release Frequency: Varies

AIRS: Permitted Facility & Emissions Listing

A listing of Air Pollution Control Division permits and emissions data.

Date of Government Version: 12/16/2010 Date Data Arrived at EDR: 12/17/2010 Date Made Active in Reports: 01/11/2011 Number of Days to Update: 25

Source: Department of Public Health & Environment Telephone: 303-692-3213 Last EDR Contact: 12/13/2010 Next Scheduled EDR Contact: 03/28/2011 Data Release Frequency: Varies

UMTRA: Uranium Mill Tailings Sites

There were nine uranium mill tailings sites in Colorado designated for cleanup under the federal Uranium Mill Tailings Radiation Control Act. These nine sites, know commonly as UMTRA sites, were remediated jointly by the State of Colorado and the U.S. Department of Energy during the late 1980's and early 1990's. Mill tailings were removed from 8 of the mill sites and relocated in engineered disposal cells. A disposal cell is designed to encapsulate the material, reduce radon emanation, and prevent the movement of water through the material. At one site, Maybell, CO, the tailings were stabilized in-place at the mill site. After remediation of the tailings was completed, the State and DOE began to investigate the residual impacts to groundwater at the mill sites. The groundwater phase of the UMTRA program is on-going.

Date of Government Version: 11/23/2004 Date Data Arrived at EDR: 03/21/2007 Date Made Active in Reports: 05/02/2007 Number of Days to Update: 42

Source: Department of Public Health & Environment Telephone: 970-248-7164 Last EDR Contact: 11/29/2010 Next Scheduled EDR Contact: 03/14/2011 Data Release Frequency: Varies

ASBESTOS: Asbestos Abatement & Demolition Projects

Asbestos abatement and demolition projects by the contractor.

Date of Government Version: 11/17/2010	Source: Department of Public Health & Environment
Date Data Arrived at EDR: 11/19/2010	Telephone: 303-692-3100
Date Made Active in Reports: 12/01/2010	Last EDR Contact: 02/14/2011
Number of Days to Update: 12	Next Scheduled EDR Contact: 05/30/2011
	Data Release Frequency: Semi-Annually

INDIAN RESERV: Indian Reservations

This map layer portrays Indian administered lands of the United States that have any area equal to or greater than 640 acres.

Date of Government Version: 12/31/2005 Date Data Arrived at EDR: 12/08/2006 Date Made Active in Reports: 01/11/2007 Number of Days to Update: 34 Source: USGS Telephone: 202-208-3710 Last EDR Contact: 01/21/2011 Next Scheduled EDR Contact: 05/02/2011 Data Release Frequency: Semi-Annually

SCRD DRYCLEANERS: State Coalition for Remediation of Drycleaners Listing

The State Coalition for Remediation of Drycleaners was established in 1998, with support from the U.S. EPA Office of Superfund Remediation and Technology Innovation. It is comprised of representatives of states with established drycleaner remediation programs. Currently the member states are Alabama, Connecticut, Florida, Illinois, Kansas, Minnesota, Missouri, North Carolina, Oregon, South Carolina, Tennessee, Texas, and Wisconsin.

Date of Government Version: 08/31/2010 Date Data Arrived at EDR: 09/01/2010 Date Made Active in Reports: 12/02/2010 Number of Days to Update: 92 Source: Environmental Protection Agency Telephone: 615-532-8599 Last EDR Contact: 02/22/2011 Next Scheduled EDR Contact: 05/09/2011 Data Release Frequency: Varies

FEDLAND: Federal and Indian Lands

Federally and Indian administrated lands of the United States. Lands included are administrated by: Army Corps of Engineers, Bureau of Reclamation, National Wild and Scenic River, National Wildlife Refuge, Public Domain Land, Wilderness, Wilderness Study Area, Wildlife Management Area, Bureau of Indian Affairs, Bureau of Land Management, Department of Justice, Forest Service, Fish and Wildlife Service, National Park Service.

Date of Government Version: 12/31/2005 Date Data Arrived at EDR: 02/06/2006 Date Made Active in Reports: 01/11/2007 Number of Days to Update: 339 Source: U.S. Geological Survey Telephone: 888-275-8747 Last EDR Contact: 01/21/2011 Next Scheduled EDR Contact: 05/02/2011 Data Release Frequency: N/A

PCB TRANSFORMER: PCB Transformer Registration Database

The database of PCB transformer registrations that includes all PCB registration submittals.

Date of Government Version: 01/01/2008	Source: Environmental Protection Agency
Date Data Arrived at EDR: 02/18/2009	Telephone: 202-566-0517
Date Made Active in Reports: 05/29/2009	Last EDR Contact: 02/04/2011
Number of Days to Update: 100	Next Scheduled EDR Contact: 05/16/2011
	Data Release Frequency: Varies

COAL ASH EPA: Coal Combustion Residues Surface Impoundments List A listing of coal combustion residues surface impoundments with high hazard potential ratings.

Source: Environmental Protection Agency Telephone: N/A Last EDR Contact: 12/21/2010 Next Scheduled EDR Contact: 03/28/2011
Next Scheduled EDR Contact: 03/28/2011 Data Release Frequency: Varies

COAL ASH DOE: Sleam-Electric Plan Operation Data A listing of power plants that store ash in surface ponds.

Date of Government Version: 12/31/2005	
Date Data Arrived at EDR: 08/07/2009	
Date Made Active in Reports: 10/22/2009	
Number of Days to Update: 76	

Source: Department of Energy Telephone: 202-586-8719 Last EDR Contact: 01/18/2011 Next Scheduled EDR Contact: 05/02/2011 Data Release Frequency: Varies

EDR PROPRIETARY RECORDS

EDR Proprietary Records

Manufactured Gas Plants: EDR Proprietary Manufactured Gas Plants

The EDR Proprietary Manufactured Gas Plant Database includes records of coal gas plants (manufactured gas plants) compiled by EDR's researchers. Manufactured gas sites were used in the United States from the 1800's to 1950's to produce a gas that could be distributed and used as fuel. These plants used whale oil, rosin, coal, or a mixture of coal, oil, and water that also produced a significant amount of waste. Many of the byproducts of the gas production, such as coal tar (oily waste containing volatile and non-volatile chemicals), sludges, oils and other compounds are potentially hazardous to human health and the environment. The byproduct from this process was frequently disposed of directly at the plant site and can remain or spread slowly, serving as a continuous source of soil and groundwater contamination.

Date of Government Version: N/A Date Data Arrived at EDR: N/A Date Made Active in Reports: N/A Number of Days to Update: N/A Source: EDR, Inc. Telephone: N/A Last EDR Contact: N/A Next Scheduled EDR Contact: N/A Data Release Frequency: No Update Planned

EDR Historical Auto Stations: EDR Proprietary Historic Gas Stations

EDR has searched selected national collections of business directories and has collected listings of potential gas station/filling station/service station sites that were available to EDR researchers. EDR's review was limited to those categories of sources that might, in EDR's opinion, include gas station/filling station/service station establishments. The categories reviewed included, but were not limited to gas, gas station, gasoline station, filling station, auto, automobile repair, auto service station, service station, etc.

Date of Government Version: N/A Date Data Arrived at EDR: N/A Date Made Active in Reports: N/A Number of Days to Update: N/A Source: EDR, Inc. Telephone: N/A Last EDR Contact: N/A Next Scheduled EDR Contact: N/A Data Release Frequency: Varies

EDR Historical Cleaners: EDR Proprietary Historic Dry Cleaners

EDR has searched selected national collections of business directories and has collected listings of potential dry cleaner sites that were available to EDR researchers. EDR's review was limited to those categories of sources that might, in EDR's opinion, include dry cleaning establishments. The categories reviewed included, but were not limited to dry cleaners, cleaners, laundry, laundromat, cleaning/laundry, wash & dry etc.

Date of Government Version: N/A Date Data Arrived at EDR: N/A Date Made Active in Reports: N/A Number of Days to Update: N/A

Source: EDR, Inc. Telephone: N/A Last EDR Contact: N/A Next Scheduled EDR Contact: N/A Data Release Frequency: Varies

COUNTY RECORDS

ADAMS COUNTY:

Summary Report on Methane Gas Hazards and Surveys Conducted on Domestic and Demolition Landfills in Adams County As of May 8, 1978, all known landfills or dumping sites in the Adams County area have been surveyed.

Date of Government Version: 05/08/1978 Date Data Arrived at EDR: 02/16/1995 Date Made Active in Reports: 04/04/1995 Number of Days to Update: 47 Source: Tri-County Health Department Telephone: 303-761-1340 Last EDR Contact: 01/27/1995 Next Scheduled EDR Contact: N/A Data Release Frequency: No Update Planned

ARAPAHOE COUNTY:

A Survey of Landfills in Arapahoe County

A survey of Arapahoe County was conducted from August through November, 1977, of all open and closed landfills and dumpsites in the county. Each of the sites found was classified as domestic or demolition.

Date of Government Version: 12/31/1978 Date Data Arrived at EDR: 02/16/1995 Date Made Active in Reports: 04/04/1995 Number of Days to Update: 47 Source: Tri-County Health Department Telephone: 303-761-1340 Last EDR Contact: 01/27/1995 Next Scheduled EDR Contact: N/A Data Release Frequency: No Update Planned

BOULDER COUNTY:

Old Landfill Sites

Landfill sites in Boulder county.

Date of Government Version: 05/01/1986 Date Data Arrived at EDR: 11/14/1995 Date Made Active in Reports: 12/07/1995 Number of Days to Update: 23 Source: Boulder County Health Department Telephone: 303-441-1182 Last EDR Contact: 01/30/1998 Next Scheduled EDR Contact: N/A Data Release Frequency: No Update Planned

DENVER COUNTY:

Landfills in Denver County Landfill sites in the city and county of Denver.

> Date of Government Version: 12/01/1994 Date Data Arrived at EDR: 12/28/1994 Date Made Active in Reports: 01/31/1995 Number of Days to Update: 34

Source: City and County of Denver Telephone: 303-436-7300 Last EDR Contact: 12/18/1994 Next Scheduled EDR Contact: N/A Data Release Frequency: No Update Planned

DOUGLAS COUNTY:

Douglas County Landfill Key Landfill sites in Douglas county.

> Date of Government Version: 06/12/1991 Date Data Arrived at EDR: 02/16/1995 Date Made Active in Reports: 04/04/1995 Number of Days to Update: 47

Source: Tri-County Health Department Telephone: 303-761-1340 Last EDR Contact: 01/27/1995 Next Scheduled EDR Contact: N/A Data Release Frequency: No Update Planned

PUEBLO COUNTY:

Designated Disposal & Landfill Sites

Only inert materials. Asphalt, cement, dirt & rock unless otherwise specified. These sites are no longer active.

Date of Government Version: 04/30/1990 Date Data Arrived at EDR: 11/16/1995 Date Made Active in Reports: 12/07/1995 Number of Days to Update: 21 Source: Pueblo City-County Health Department Telephone: 719-583-4300 Last EDR Contact: 11/13/1995 Next Scheduled EDR Contact: N/A Data Release Frequency: No Update Planned

TRI COUNTY:

Tri-County Area Solid Waste Facilities List (Adams, Arapahoe and Douglas Counties) Closed Domestic Landfills in Adams County, Closed Domestic Landfills in Arapahoe County, Closed Demolition Landfills in Arapahoe County, Closed Domestic Landfills in Douglas County.

Date of Government Version: 10/15/1983 Date Data Arrived at EDR: 02/16/1995 Date Made Active in Reports: 04/04/1995 Number of Days to Update: 47 Source: Tri-County Health Department Telephone: 303-761-1340 Last EDR Contact: 01/27/1995 Next Scheduled EDR Contact: N/A Data Release Frequency: No Update Planned

WELD COUNTY:

Solid Waste Facilities in Weld County Solid Waste Facilities in Weld County.

> Date of Government Version: 11/01/2010 Date Data Arrived at EDR: 11/19/2010 Date Made Active in Reports: 12/01/2010 Number of Days to Update: 12

Source: Weld County Department of Public Health Telephone: 970-304-6415 Last EDR Contact: 02/14/2011 Next Scheduled EDR Contact: 05/30/2011 Data Release Frequency: No Update Planned

OTHER DATABASE(S)

Depending on the geographic area covered by this report, the data provided in these specialty databases may or may not be complete. For example, the existence of wetlands information data in a specific report does not mean that all wetlands in the area covered by the report are included. Moreover, the absence of any reported wetlands information does not necessarily mean that wetlands do not exist in the area covered by the report.

CT MANIFEST: Hazardous Waste Manifest Data

Facility and manifest data. Manifest is a document that lists and tracks hazardous waste from the generator through transporters to a tsd facility.

Date of Government Version: 12/31/2007 Date Data Arrived at EDR: 08/26/2009 Date Made Active in Reports: 09/11/2009 Number of Days to Update: 16 Source: Department of Environmental Protection Telephone: 860-424-3375 Last EDR Contact: 12/01/2010 Next Scheduled EDR Contact: 03/07/2011 Data Release Frequency: Annually

NY MANIFEST: Facility and Manifest Data

Manifest is a document that lists and tracks hazardous waste from the generator through transporters to a TSD facility.

Date of Government Version: 10/28/2010 Date Data Arrived at EDR: 11/09/2010 Date Made Active in Reports: 12/17/2010 Number of Days to Update: 38 Source: Department of Environmental Conservation Telephone: 518-402-8651 Last EDR Contact: 02/09/2011 Next Scheduled EDR Contact: 05/23/2011 Data Release Frequency: Annually

PA MANIFEST: Manifest Information Hazardous waste manifest information.

> Date of Government Version: 12/31/2008 Date Data Arrived at EDR: 12/01/2009 Date Made Active in Reports: 12/14/2009 Number of Days to Update: 13

Source: Department of Environmental Protection Telephone: 717-783-8990 Last EDR Contact: 02/18/2011 Next Scheduled EDR Contact: 06/06/2011 Data Release Frequency: Annually

WI MANIFEST: Manifest Information Hazardous waste manifest information.

Date of Government Version: 12/31/2009 Date Data Arrived at EDR: 07/06/2010 Date Made Active in Reports: 07/26/2010 Number of Days to Update: 20 Source: Department of Natural Resources Telephone: N/A Last EDR Contact: 12/16/2010 Next Scheduled EDR Contact: 04/04/2011 Data Release Frequency: Annually

Oil/Gas Pipelines: This data was obtained by EDR from the USGS in 1994. It is referred to by USGS as GeoData Digital Line Graphs from 1:100,000-Scale Maps. It was extracted from the transportation category including some oil, but primarily gas pipelines.

Electric Power Transmission Line Data

Source: Rextag Strategies Corp.

Telephone: (281) 769-2247

U.S. Electric Transmission and Power Plants Systems Digital GIS Data

Sensitive Receptors: There are individuals deemed sensitive receptors due to their fragile immune systems and special sensitivity to environmental discharges. These sensitive receptors typically include the elderly, the sick, and children. While the location of all sensitive receptors cannot be determined, EDR indicates those buildings and facilities - schools, daycares, hospitals, medical centers, and nursing homes - where individuals who are sensitive receptors are likely to be located.

AHA Hospitals:

Source: American Hospital Association, Inc. Telephone: 312-280-5991 The database includes a listing of hospitals based on the American Hospital Association's annual survey of hospitals. Medical Centers: Provider of Services Listing Source: Centers for Medicare & Medicaid Services Telephone: 410-786-3000 A listing of hospitals with Medicare provider number, produced by Centers of Medicare & Medicaid Services, a federal agency within the U.S. Department of Health and Human Services. Nursing Homes Source: National Institutes of Health Telephone: 301-594-6248 Information on Medicare and Medicaid certified nursing homes in the United States. **Public Schools** Source: National Center for Education Statistics Telephone: 202-502-7300 The National Center for Education Statistics' primary database on elementary and secondary public education in the United States. It is a comprehensive, annual, national statistical database of all public elementary and secondary schools and school districts, which contains data that are comparable across all states. **Private Schools** Source: National Center for Education Statistics

Telephone: 202-502-7300

The National Center for Education Statistics' primary database on private school locations in the United States.

Daycare Centers: Daycare Listing

Source: Department of Human Services Telephone: 303-866-5958

Flood Zone Data: This data, available in select counties across the country, was obtained by EDR in 2003 & 2009 from the Federal Emergency Management Agency (FEMA). Data depicts 100-year and 500-year flood zones as defined by FEMA.

NWI: National Wetlands Inventory. This data, available in select counties across the country, was obtained by EDR in 2002 and 2005 from the U.S. Fish and Wildlife Service.

State Wetlands Data: Riparian Vegetation Data Source: Division of Wildlife Telephone: 970-416-3360

STREET AND ADDRESS INFORMATION

© 2010 Tele Atlas North America, Inc. All rights reserved. This material is proprietary and the subject of copyright protection and other intellectual property rights owned by or licensed to Tele Atlas North America, Inc. The use of this material is subject to the terms of a license agreement. You will be held liable for any unauthorized copying or disclosure of this material.